Development of National Flood Protection Plan-IV (NFPP-IV) and Related Studies to Enhance Capacity Building of Federal Flood Commission-FFC

FLOOD PROTECTION PLAN-IV (Ten Years Plan)

TABLE OF CONTENTS

Page No.

TABLE OF CONTENTS LIST OF TABLES LIST OF FIGURES PROJECT ORGANIZATION LIST OF ABBREVIATIONS/ACRONYMS	iv v vi iii
EXECUTIVE SUMMARYES-	·1
1 INTRODUCTION 1.1 Background 1.2 Engagement of Consultants and Main Tasks 1.3 Flood Mechanics and History of Floods in Pakistan 1.3.1 Flood Mechanics 1.3.2 History of Floods 1.3.3 Historic Flood Damages	1 2 2 4
2 REVIEW OF EXISTING FLOOD MANAGEMENT PRACTICES	233445556 66692222223
3 PLANNING STRATEGY, OBJECTIVES AND GOALS OF NFPP-IV 2 3.1 National Water Policy 2 3.2 Planning Objective and Goals 2 3.3 Planning Strategy. 2	23 24

4	INTEGR	ATED FLOOD MANAGEMENT	25
-	-	neral	-
		mponents of Integrated Flood Management	
		n-structural Measures and Future Challenges	
	4.3.1	Watershed Management	26
	4.3.2	Global Warming	27
	4.3.3	Role of Mangla and Tarbela Reservoirs in Flood Mitigation	28
	4.3.4	Floodplain Mapping and Zoning	29
	4.3.5	Floodplain Regulations	30
	4.3.6	Flood Forecasting and Warning	30
	4.3.7	Strengthening of Rain and River Gauging Network	32
	4.3.8	Trans-boundary Water Management	
	4.3.9	Environmental Management	35
	4.3.10	Financial Resource Management	
		Information and Education of Stakeholders	
	4.3.12	Disaster Preparedness	36
		Flood Insurance	
		Unified Design Criteria for Flood Protection Structures	
		Capacity Building of Organizations/Agencies	
		uctural Measures	
	4.4.1	Dams and Reservoirs	39
	4.4.2	Embankments/Bunds, Spurs and Studs	39
	4.4.3	Gabions and Protection/Retaining Walls	39
	4.4.4	Diversions of High flows through Breaching Sections	39
	4.4.5	Diversion / Escape Channels	
	4.4.6	Channel Improvements	46
5	FLOOD	PROTECTION INVESTMENT PLAN	49
	5.1 Ge		
		neral	
	5.2 Pre	evious Financial Provisions	49
	5.2 Pre 5.3 Inv	evious Financial Provisions estment Schedule for NFPP-IV	49 50
	5.2 Pre 5.3 Inv 5.3.1	evious Financial Provisions estment Schedule for NFPP-IV Identification, Evaluation and Selection of Flood Protection Schemes	49 50 50
	5.2 Pre 5.3 Inv 5.3.1 5.3.2	evious Financial Provisions estment Schedule for NFPP-IV Identification, Evaluation and Selection of Flood Protection Schemes Prioritizing of Schemes and Phasing	49 50 50 53
	5.2 Pre 5.3 Inv 5.3.1 5.3.2 5.3.3	evious Financial Provisions estment Schedule for NFPP-IV Identification, Evaluation and Selection of Flood Protection Schemes Prioritizing of Schemes and Phasing Investment Schedule/Plan	49 50 50 53 54
	5.2 Pre 5.3 Inv 5.3.1 5.3.2 5.3.3 5.4 De	evious Financial Provisions estment Schedule for NFPP-IV Identification, Evaluation and Selection of Flood Protection Schemes Prioritizing of Schemes and Phasing Investment Schedule/Plan scription on Investment Categories	49 50 50 53 54 55
	5.2 Pre 5.3 Inv 5.3.1 5.3.2 5.3.3 5.4 De 5.4.1	evious Financial Provisions estment Schedule for NFPP-IV Identification, Evaluation and Selection of Flood Protection Schemes Prioritizing of Schemes and Phasing Investment Schedule/Plan scription on Investment Categories Completion of On-Going Projects/Liability	49 50 53 53 54 55 55
	5.2 Pre 5.3 Inv 5.3.1 5.3.2 5.3.3 5.4 De 5.4.1 5.4.2	evious Financial Provisions estment Schedule for NFPP-IV Identification, Evaluation and Selection of Flood Protection Schemes Prioritizing of Schemes and Phasing Investment Schedule/Plan scription on Investment Categories Completion of On-Going Projects/Liability Construction of Flood Protection Structures/Works of Major & Other Rivers	49 50 53 53 54 55 55 62
	5.2 Pre 5.3 Inv 5.3.1 5.3.2 5.3.3 5.4 De 5.4.1 5.4.2 5.4.2 5.4.3	evious Financial Provisions estment Schedule for NFPP-IV Identification, Evaluation and Selection of Flood Protection Schemes Prioritizing of Schemes and Phasing Investment Schedule/Plan scription on Investment Categories Completion of On-Going Projects/Liability Construction of Flood Protection Structures/Works of Major & Other Rivers Flood Management Structures across Hill Torrents	49 50 53 53 55 55 62 63
	5.2 Pre 5.3 Inv 5.3.1 5.3.2 5.3.3 5.4 De 5.4.1 5.4.2 5.4.3 5.4.3 5.4.4	evious Financial Provisions estment Schedule for NFPP-IV Identification, Evaluation and Selection of Flood Protection Schemes Prioritizing of Schemes and Phasing Investment Schedule/Plan scription on Investment Categories Completion of On-Going Projects/Liability Construction of Flood Protection Structures/Works of Major & Other Rivers Flood Management Structures across Hill Torrents Feasibility and Detailed Design Studies of Barrages and Hydraulic Structures	49 50 53 53 54 55 62 63 64
	5.2 Pre 5.3 Inv 5.3.1 5.3.2 5.3.3 5.4 De 5.4.1 5.4.2 5.4.3 5.4.3 5.4.4 5.4.5	evious Financial Provisions estment Schedule for NFPP-IV Identification, Evaluation and Selection of Flood Protection Schemes Prioritizing of Schemes and Phasing Investment Schedule/Plan scription on Investment Categories Completion of On-Going Projects/Liability Construction of Flood Protection Structures/Works of Major & Other Rivers Flood Management Structures across Hill Torrents Feasibility and Detailed Design Studies of Barrages and Hydraulic Structures Coastal Flood Protection Works	49 50 53 53 55 55 62 63 64 65
	5.2 Pre 5.3 Inv 5.3.1 5.3.2 5.3.3 5.4 De 5.4.1 5.4.2 5.4.3 5.4.3 5.4.4 5.4.5 5.4.6	evious Financial Provisions estment Schedule for NFPP-IV Identification, Evaluation and Selection of Flood Protection Schemes Prioritizing of Schemes and Phasing Investment Schedule/Plan scription on Investment Categories Completion of On-Going Projects/Liability Construction of Flood Protection Structures/Works of Major & Other Rivers Flood Management Structures across Hill Torrents Feasibility and Detailed Design Studies of Barrages and Hydraulic Structures Coastal Flood Protection Works Measures for GLOFs & Land Sliding in Hilly Areas	49 50 53 54 55 62 63 64 65 65
	5.2 Pre 5.3 Inv 5.3.1 5.3.2 5.3.3 5.4 De 5.4.1 5.4.2 5.4.3 5.4.3 5.4.4 5.4.5 5.4.6 5.4.6 5.4.7	evious Financial Provisions estment Schedule for NFPP-IV Identification, Evaluation and Selection of Flood Protection Schemes Prioritizing of Schemes and Phasing Investment Schedule/Plan scription on Investment Categories Completion of On-Going Projects/Liability Construction of Flood Protection Structures/Works of Major & Other Rivers Flood Management Structures across Hill Torrents Feasibility and Detailed Design Studies of Barrages and Hydraulic Structures Coastal Flood Protection Works Measures for GLOFs & Land Sliding in Hilly Areas Remodeling and Proper Maintenance of Drainage System in Lower Indus	49 50 53 54 55 62 63 64 65 65 66
	5.2 Pre 5.3 Inv 5.3.1 5.3.2 5.3.3 5.4 De 5.4.1 5.4.2 5.4.3 5.4.3 5.4.4 5.4.5 5.4.6	evious Financial Provisions estment Schedule for NFPP-IV Identification, Evaluation and Selection of Flood Protection Schemes Prioritizing of Schemes and Phasing Investment Schedule/Plan scription on Investment Categories Completion of On-Going Projects/Liability Construction of Flood Protection Structures/Works of Major & Other Rivers Flood Management Structures across Hill Torrents Feasibility and Detailed Design Studies of Barrages and Hydraulic Structures Coastal Flood Protection Works Measures for GLOFs & Land Sliding in Hilly Areas Remodeling and Proper Maintenance of Drainage System in Lower Indus Master Planning, Feasibility Studies, Detailed Designing and Implementation, Inclu	49 50 53 54 55 62 63 63 65 65 66 ding
	5.2 Pre 5.3 Inv 5.3.1 5.3.2 5.3.3 5.4 De 5.4.1 5.4.2 5.4.3 5.4.4 5.4.5 5.4.6 5.4.7 5.4.8	evious Financial Provisions estment Schedule for NFPP-IV Identification, Evaluation and Selection of Flood Protection Schemes Prioritizing of Schemes and Phasing Investment Schedule/Plan scription on Investment Categories Completion of On-Going Projects/Liability Construction of Flood Protection Structures/Works of Major & Other Rivers Flood Management Structures across Hill Torrents Feasibility and Detailed Design Studies of Barrages and Hydraulic Structures Coastal Flood Protection Works Measures for GLOFs & Land Sliding in Hilly Areas Remodeling and Proper Maintenance of Drainage System in Lower Indus Master Planning, Feasibility Studies, Detailed Designing and Implementation, Inclu Physical Model Study of All Major Rivers and Railway Bridges	49 50 53 53 55 62 63 64 65 65 66 ding 66
	5.2 Pre 5.3 Inv 5.3.1 5.3.2 5.3.3 5.4 De 5.4.1 5.4.2 5.4.3 5.4.4 5.4.5 5.4.6 5.4.7 5.4.8 5.4.9	evious Financial Provisions estment Schedule for NFPP-IV Identification, Evaluation and Selection of Flood Protection Schemes Prioritizing of Schemes and Phasing Investment Schedule/Plan scription on Investment Categories Completion of On-Going Projects/Liability Construction of Flood Protection Structures/Works of Major & Other Rivers Flood Management Structures across Hill Torrents Feasibility and Detailed Design Studies of Barrages and Hydraulic Structures Coastal Flood Protection Works Measures for GLOFs & Land Sliding in Hilly Areas Remodeling and Proper Maintenance of Drainage System in Lower Indus Master Planning, Feasibility Studies, Detailed Designing and Implementation, Inclu Physical Model Study of All Major Rivers and Railway Bridges Flood Mitigation, Channelization and Execution of the Lai Nullah Project	49 50 53 53 55 62 63 64 65 66 ding 66 66
	5.2 Pre 5.3 Inv 5.3.1 5.3.2 5.3.3 5.4 De 5.4.1 5.4.2 5.4.3 5.4.4 5.4.5 5.4.6 5.4.7 5.4.8 5.4.9	evious Financial Provisions estment Schedule for NFPP-IV Identification, Evaluation and Selection of Flood Protection Schemes Prioritizing of Schemes and Phasing Investment Schedule/Plan scription on Investment Categories Completion of On-Going Projects/Liability Construction of Flood Protection Structures/Works of Major & Other Rivers Flood Management Structures across Hill Torrents Flood Management Structures across Hill Torrents Feasibility and Detailed Design Studies of Barrages and Hydraulic Structures Coastal Flood Protection Works Measures for GLOFs & Land Sliding in Hilly Areas Remodeling and Proper Maintenance of Drainage System in Lower Indus Master Planning, Feasibility Studies, Detailed Designing and Implementation, Inclu Physical Model Study of All Major Rivers and Railway Bridges Flood Mitigation, Channelization and Execution of the Lai Nullah Project	49 50 53 54 55 62 63 63 65 65 65 ding 66 ding 66
	5.2 Pre 5.3 Inv 5.3.1 5.3.2 5.3.3 5.4 De 5.4.1 5.4.2 5.4.3 5.4.4 5.4.5 5.4.6 5.4.7 5.4.8 5.4.9 5.4.10	evious Financial Provisions estment Schedule for NFPP-IV Identification, Evaluation and Selection of Flood Protection Schemes Prioritizing of Schemes and Phasing Investment Schedule/Plan scription on Investment Categories Completion of On-Going Projects/Liability Construction of Flood Protection Structures/Works of Major & Other Rivers Flood Management Structures across Hill Torrents Feasibility and Detailed Design Studies of Barrages and Hydraulic Structures Coastal Flood Protection Works Measures for GLOFs & Land Sliding in Hilly Areas Remodeling and Proper Maintenance of Drainage System in Lower Indus Master Planning, Feasibility Studies, Detailed Designing and Implementation, Inclu Physical Model Study of All Major Rivers and Railway Bridges Flood Mitigation, Channelization and Execution of the Lai Nullah Project Study to be conducted for improving the Existing Strom Drainage System of Urban Areas (Major Cities)	49 50 53 54 55 62 63 64 65 66 ding 66 66 66
	5.2 Pre 5.3 Inv 5.3.1 5.3.2 5.3.3 5.4 De 5.4.1 5.4.2 5.4.3 5.4.4 5.4.5 5.4.6 5.4.7 5.4.8 5.4.9 5.4.10	evious Financial Provisions estment Schedule for NFPP-IV Identification, Evaluation and Selection of Flood Protection Schemes Prioritizing of Schemes and Phasing Investment Schedule/Plan scription on Investment Categories Completion of On-Going Projects/Liability Construction of Flood Protection Structures/Works of Major & Other Rivers Flood Management Structures across Hill Torrents Feasibility and Detailed Design Studies of Barrages and Hydraulic Structures Coastal Flood Protection Works Measures for GLOFs & Land Sliding in Hilly Areas Remodeling and Proper Maintenance of Drainage System in Lower Indus Master Planning, Feasibility Studies, Detailed Designing and Implementation, Inclu Physical Model Study of All Major Rivers and Railway Bridges Flood Mitigation, Channelization and Execution of the Lai Nullah Project Study to be conducted for improving the Existing Strom Drainage System of Urban Areas (Major Cities) Provision of Annual Funds under Provincial ADPs for Flood Fighting Activities durin	49 50 53 54 55 62 63 64 65 66 ding 66 66 67
	5.2 Pre 5.3 Inv 5.3.1 5.3.2 5.3.3 5.4 De 5.4.1 5.4.2 5.4.3 5.4.4 5.4.5 5.4.6 5.4.7 5.4.8 5.4.9 5.4.10	evious Financial Provisions estment Schedule for NFPP-IV Identification, Evaluation and Selection of Flood Protection Schemes Prioritizing of Schemes and Phasing Investment Schedule/Plan scription on Investment Categories Completion of On-Going Projects/Liability Construction of Flood Protection Structures/Works of Major & Other Rivers Flood Management Structures across Hill Torrents Flood Management Structures across Hill Torrents Food Management Structures across Hill Torrents Coastal Flood Protection Works Measures for GLOFs & Land Sliding in Hilly Areas Remodeling and Proper Maintenance of Drainage System in Lower Indus Master Planning, Feasibility Studies, Detailed Designing and Implementation, Inclu Physical Model Study of All Major Rivers and Railway Bridges Flood Mitigation, Channelization and Execution of the Lai Nullah Project Study to be conducted for improving the Existing Strom Drainage System of Urban Areas (Major Cities) Provision of Annual Funds under Provincial ADPs for Flood Fighting Activities durin Flood Season and procurement & repair of Flood Fighting Equipment/ Machinery u	49 50 53 53 55 62 63 65 65 66 ding 66 ding 66 66 67 ng inder
	5.2 Pre 5.3 Inv 5.3.1 5.3.2 5.3.3 5.4 De 5.4.1 5.4.2 5.4.3 5.4.4 5.4.5 5.4.6 5.4.7 5.4.8 5.4.9 5.4.10 5.4.11	evious Financial Provisions estment Schedule for NFPP-IV Identification, Evaluation and Selection of Flood Protection Schemes Prioritizing of Schemes and Phasing Investment Schedule/Plan scription on Investment Categories Completion of On-Going Projects/Liability Construction of Flood Protection Structures/Works of Major & Other Rivers Flood Management Structures across Hill Torrents Feasibility and Detailed Design Studies of Barrages and Hydraulic Structures Coastal Flood Protection Works Measures for GLOFs & Land Sliding in Hilly Areas Remodeling and Proper Maintenance of Drainage System in Lower Indus Master Planning, Feasibility Studies, Detailed Designing and Implementation, Inclu Physical Model Study of All Major Rivers and Railway Bridges Flood Mitigation, Channelization and Execution of the Lai Nullah Project Study to be conducted for improving the Existing Strom Drainage System of Urban Areas (Major Cities) Provision of Annual Funds under Provincial ADPs for Flood Fighting Activities durin Flood Season and procurement & repair of Flood Fighting Equipment/ Machinery u PID	49 50 53 53 55 62 63 65 65 66 ding 66 ding 66 66 67 ng inder
	5.2 Pre 5.3 Inv 5.3.1 5.3.2 5.3.3 5.4 De 5.4.1 5.4.2 5.4.3 5.4.4 5.4.5 5.4.6 5.4.7 5.4.8 5.4.9 5.4.10 5.4.11	evious Financial Provisions estment Schedule for NFPP-IV Identification, Evaluation and Selection of Flood Protection Schemes Prioritizing of Schemes and Phasing Investment Schedule/Plan scription on Investment Categories Completion of On-Going Projects/Liability Construction of Flood Protection Structures/Works of Major & Other Rivers Flood Management Structures across Hill Torrents Feasibility and Detailed Design Studies of Barrages and Hydraulic Structures Coastal Flood Protection Works Measures for GLOFs & Land Sliding in Hilly Areas Remodeling and Proper Maintenance of Drainage System in Lower Indus Master Planning, Feasibility Studies, Detailed Designing and Implementation, Inclu Physical Model Study of All Major Rivers and Railway Bridges Flood Mitigation, Channelization and Execution of the Lai Nullah Project Study to be conducted for improving the Existing Strom Drainage System of Urban Areas (Major Cities) Provision of Annual Funds under Provincial ADPs for Flood Fighting Activities durin Flood Season and procurement & repair of Flood Fighting Equipment/ Machinery u PID Pup-gradation & Expansion in the Existing Flood Forecasting & Warning System of	49 50 53 54 55 62 63 64 65 66 ding 66 66 67 ng inder 67
	5.2 Pre 5.3 Inv 5.3.1 5.3.2 5.3.3 5.4 De 5.4.1 5.4.2 5.4.3 5.4.4 5.4.5 5.4.6 5.4.7 5.4.8 5.4.9 5.4.10 5.4.11 5.4.12	evious Financial Provisions estment Schedule for NFPP-IV Identification, Evaluation and Selection of Flood Protection Schemes Prioritizing of Schemes and Phasing Investment Schedule/Plan scription on Investment Categories Completion of On-Going Projects/Liability Construction of Flood Protection Structures/Works of Major & Other Rivers Flood Management Structures across Hill Torrents Feasibility and Detailed Design Studies of Barrages and Hydraulic Structures Coastal Flood Protection Works. Measures for GLOFs & Land Sliding in Hilly Areas Remodeling and Proper Maintenance of Drainage System in Lower Indus Master Planning, Feasibility Studies, Detailed Designing and Implementation, Inclu Physical Model Study of All Major Rivers and Railway Bridges Flood Mitigation, Channelization and Execution of the Lai Nullah Project Study to be conducted for improving the Existing Strom Drainage System of Urban Areas (Major Cities) Provision of Annual Funds under Provincial ADPs for Flood Fighting Activities durin Flood Season and procurement & repair of Flood Fighting Equipment/ Machinery u PID Up-gradation & Expansion in the Existing Flood Forecasting & Warning System of Pakistan Meteorological Department.	49 50 53 54 55 62 62 63 64 65 66 ding 66 66 67 ng inder 67 67
	5.2 Pre 5.3 Inv 5.3.1 5.3.2 5.3.3 5.4 De 5.4.1 5.4.2 5.4.3 5.4.4 5.4.5 5.4.6 5.4.7 5.4.8 5.4.9 5.4.10 5.4.11 5.4.12	evious Financial Provisions estment Schedule for NFPP-IV Identification, Evaluation and Selection of Flood Protection Schemes Prioritizing of Schemes and Phasing Investment Schedule/Plan scription on Investment Categories Completion of On-Going Projects/Liability Construction of Flood Protection Structures/Works of Major & Other Rivers Flood Management Structures across Hill Torrents Feasibility and Detailed Design Studies of Barrages and Hydraulic Structures Coastal Flood Protection Works Measures for GLOFs & Land Sliding in Hilly Areas Remodeling and Proper Maintenance of Drainage System in Lower Indus Master Planning, Feasibility Studies, Detailed Designing and Implementation, Inclu Physical Model Study of All Major Rivers and Railway Bridges Flood Mitigation, Channelization and Execution of the Lai Nullah Project Study to be conducted for improving the Existing Strom Drainage System of Urban Areas (Major Cities) Provision of Annual Funds under Provincial ADPs for Flood Fighting Activities durin Flood Season and procurement & repair of Flood Fighting Equipment/ Machinery u PID Pup-gradation & Expansion in the Existing Flood Forecasting & Warning System of	49 50 53 54 55 62 63 64 65 65 66 ding 66 ding 66 67 ng 67 ng 67 ng 67 ng 67 ng 67

	5.4.14	Study to be conducted for Removal of Encroachments from High Risk Areas River	
	5.4.15	Development of Watershed Management in the uplands of Major Rivers and	Hill
		Torrents Areas	
	5.4.16	Wetland Sites Recommended by RAMSAR Advisory Mission	70
	5.4.17	Disaster Management Activities by NDMA including Rescue and Relief	71
	5.4.18	Capacity Building and Staff Training of Institutions	71
	5.4.19	Drought Management with Floods	72
6		APPROVAL THROUGH COUNCIL OF COMMON INTERESTS	72
Ŭ		ckground	
	6.2 CC	I Meetings and Decisions/Recommendations	73
		mpliance of CCI Recommendations	
		Consultative Meeting with Balochistan Province	
		Consultative Meeting with Khyber Pakhtunkhwa Province	
		Consultative Meeting with Sindh Province	
		Consultative Meeting with Punjab Province	
		NDMA and PMD Additional Suggestions	
	6.4 Wa	y Forward	82
7	CONCLU	ISIONS AND RECOMMENDATIONS	
7		SIONS AND RECOMMENDATIONS	
7			82
7	7.1 No 7.1.1	n-Structural Measures Watershed Management Global Warming and Climate Change	82 82 83
7	7.1 No 7.1.1	n-Structural Measures Watershed Management Global Warming and Climate Change Revision of SOPs for Operation of Major Reservoirs	82 82 83 83
7	7.1 No 7.1.1 7.1.2	n-Structural Measures Watershed Management Global Warming and Climate Change Revision of SOPs for Operation of Major Reservoirs Environmental Management	
7	7.1 No 7.1.1 7.1.2 7.1.3	n-Structural Measures Watershed Management Global Warming and Climate Change Revision of SOPs for Operation of Major Reservoirs	
7	7.1 No 7.1.1 7.1.2 7.1.3 7.1.4	n-Structural Measures Watershed Management Global Warming and Climate Change Revision of SOPs for Operation of Major Reservoirs Environmental Management Financial Resource Management Flood Forecasting and Warning Systems	82 82 83 83 83 83 83 83 83 83
7	7.1 No 7.1.1 7.1.2 7.1.3 7.1.4 7.1.5	n-Structural Measures Watershed Management Global Warming and Climate Change Revision of SOPs for Operation of Major Reservoirs Environmental Management Financial Resource Management	82 82 83 83 83 83 83 83 83 83
7	7.1 No 7.1.1 7.1.2 7.1.3 7.1.4 7.1.5 7.1.6	n-Structural Measures Watershed Management Global Warming and Climate Change Revision of SOPs for Operation of Major Reservoirs Environmental Management Financial Resource Management Flood Forecasting and Warning Systems	
7	7.1 No 7.1.1 7.1.2 7.1.3 7.1.4 7.1.5 7.1.6 7.1.7	n-Structural Measures Watershed Management Global Warming and Climate Change Revision of SOPs for Operation of Major Reservoirs Environmental Management Financial Resource Management Flood Forecasting and Warning Systems Floodplain Policies and Legislation	82 83 83 83 83 83 83 83 84 84 84 84
7	7.1 No 7.1.1 7.1.2 7.1.3 7.1.4 7.1.5 7.1.6 7.1.7 7.1.8 7.1.9	n-Structural Measures Watershed Management Global Warming and Climate Change Revision of SOPs for Operation of Major Reservoirs Environmental Management Financial Resource Management Flood Forecasting and Warning Systems Floodplain Policies and Legislation Floodplain Mapping and Zoning other than Indus River and its Tributaries	82 83 83 83 83 83 83 83 84 84 84 84 84
7	7.1 No 7.1.1 7.1.2 7.1.3 7.1.4 7.1.5 7.1.6 7.1.7 7.1.8 7.1.9 7.1.10 7.2 Str	n-Structural Measures Watershed Management Global Warming and Climate Change Revision of SOPs for Operation of Major Reservoirs Environmental Management Financial Resource Management Flood Forecasting and Warning Systems Floodplain Policies and Legislation Floodplain Policies and Legislation Floodplain Mapping and Zoning other than Indus River and its Tributaries Community Awareness and Preparedness Institutional Capacity Building	82 83 83 83 83 83 83 83 84 84 84 84 84 84 85 85
7	7.1 No 7.1.1 7.1.2 7.1.3 7.1.4 7.1.5 7.1.6 7.1.7 7.1.8 7.1.9 7.1.10 7.2 Str 7.2.1	n-Structural Measures Watershed Management Global Warming and Climate Change Revision of SOPs for Operation of Major Reservoirs Environmental Management Financial Resource Management Flood Forecasting and Warning Systems Floodplain Policies and Legislation Floodplain Policies and Legislation Floodplain Mapping and Zoning other than Indus River and its Tributaries Community Awareness and Preparedness Institutional Capacity Building uctural Measures Flood Protection Works	82 83 83 83 83 83 83 83 84 84 84 84 84 84 85 85 85
7	7.1 No 7.1.1 7.1.2 7.1.3 7.1.4 7.1.5 7.1.6 7.1.7 7.1.8 7.1.9 7.1.10 7.2 Str 7.2.1 7.2.2	 Structural Measures	82 83 83 83 83 83 83 83 83 84 84 84 84 84 85 85 85 85 85
7	7.1 No 7.1.1 7.1.2 7.1.3 7.1.4 7.1.5 7.1.6 7.1.7 7.1.8 7.1.9 7.1.10 7.2 Str 7.2.1	n-Structural Measures Watershed Management Global Warming and Climate Change Revision of SOPs for Operation of Major Reservoirs Environmental Management Financial Resource Management Flood Forecasting and Warning Systems Floodplain Policies and Legislation Floodplain Mapping and Zoning other than Indus River and its Tributaries Community Awareness and Preparedness Institutional Capacity Building ectural Measures Flood Protection Works Rehabilitation and Capacity Enhancement of Barrages/Bridges Dams and Storages	82 83 83 83 83 83 83 83 84 84 84 84 84 84 85 85 85 85 85 85 85
7	7.1 No 7.1.1 7.1.2 7.1.3 7.1.4 7.1.5 7.1.6 7.1.7 7.1.8 7.1.9 7.1.10 7.2 Str 7.2.1 7.2.2 7.2.3 7.2.4	Matershed Management Watershed Management Global Warming and Climate Change. Revision of SOPs for Operation of Major Reservoirs. Environmental Management Financial Resource Management Flood Forecasting and Warning Systems Floodplain Policies and Legislation Floodplain Mapping and Zoning other than Indus River and its Tributaries Community Awareness and Preparedness Institutional Capacity Building Uctural Measures. Flood Protection Works Rehabilitation and Capacity Enhancement of Barrages/Bridges Dams and Storages.	82 83 83 83 83 83 83 83 83 84 84 84 84 84 84 85 85 85 85 85 85 85 85

ANNEXES

Annex-1:	List of Recommended Works/Schemes along with Investment Schedule for NFPP-IV
Annex-2:	Proposed Additional Schemes by Provinces and NDMA & PMD

LIST OF TABLES

Page No.

Table 1: Comparison of 2010 Monsoon Rainfall with Mean Rainfall in Northern Parts of Pakistan	5
Table 2: Comparison of Historic Flood Peaks during 2010 with Highest Records	6
Table 3: Rainfall Recorded in Sindh Province during 2011 Monsoon	9
Table 4: Historical Flood Damages in Pakistan, 1950-2014	.12
Table 5: Summary of Federal Investment on Flood Protection Works/Schemes	.13
Table 6: Existing Flood Protection Facilities	
Table 7: Existing Flood Protection Structures	.21
Table 8: Non-structural and Structural Measures in Integrated Flood Management	.26
Table 9: WMO Guideline for Gauge Density (Area in Km ²)	. 32
Table 10: List of Existing Breaching Sections	.41
Table 11: Allocation of Funds	
Table 12: Summary of Budget Allocation and Releases under Normal/Emergent Flood Program	.50
Table 13: Proposed Projects/ Schemes and Associated Costs Collected Under NFPP-IV Studies	.51
Table 14: Summary of Non-structural Projects	
Table 15: Summary of Selected Projects/Schemes for NFPP-IV	. 52
Table 16: Selected Types of Projects/Schemes	
Table 17: Category-wise Investment Plan for NFPP-IV: 2015-16 to 2024-25	
Table 18: Ten (10) Years Investment Plan	
Table 19: Projects Recommended for Studies under NFPP-IV	
Table 20: Executed Projects during 2008-2013	.61
Table 21: Summary of Ongoing Projects	.61
Table 22: Summary of Proposed Flood Protection Works in Various River Reaches	.62
Table 23: Cost Estimates for Hill Torrent Management across Provinces and Federal Agencies	
Table 24: Details of Structures to be studied	
Table 25: Capacity Building under Proposed NFPP-IV (2015-16 TO 2024-25)	.72
Table 26: Original Proposed Cost of NFPP-IV vs Total Demand After CCI Meeting	.75
Table 27: Revised Investment Schedule for NFPP-IV (10 Year Plan)	
Table 28: Revised NFPP-IV Investment plan (Phase-I & Phase-II)	.80

LIST OF FIGURES

Page No.

Figure 1: Historical Storm Tracks	4
Figure 2: Inundation Areas during 2010 Flood in Indus River System	6
Figure 3: Forecast of Second Flood Peak by PMD (Source PMD)	11
Figure 4: Existing and Future Dams	20
Figure 5: Hourly Inflows, Outflows and Reservoir Levels at Mangla During 2014 flood	29
Figure 6: High, Medium and Low Flood Risk Area Map on District Level	30
Figure 7: Analysis for New Gauges as per WMO Recommended Density in Gomal River Basin	33
Figure 8: Ranges of Existing and Proposed Radars	34
Figure 9: Piezometric Line and Pressure Head Contours in an Embankment using	
Seep / W-Geostudio (2007)	37
Figure 10: Main Modules of Proposed System	38
Figure 11: Escape Route-1 for Guddu Barrage	44
Figure 12: Escape Route 2 for Sukkur Barrage	44
Figure 13: GIS Based Assessment of Flow paths on Left Embankment of Panjnad Barrage	46
Figure 14: Drainage Channels in Urban Areas	47
Figure 15: Bottleneck below Guddu Barrage	
Figure 16: Reduction in Conveyance Capacity near Qadirpur	
Figure 17: River Encroachment Downstream of Sukkur Barrage	49

PROJECT ORGANIZATION

The Members of the WCAP during the preparation of the National Flood Protection Plan-IV are listed below:

Designation

- 1. Project Director/Chief Engineering Advisor/ Chairman Federal Flood Commission
- 2. Team Leader/Chief Engineer (FFC)
- 3. Director Technical/Principal River Engineer
- 4. Principal River Engineer
- 5. Manager Finance

<u>Name</u>

Mr. Asjad Imtiaz Ali

- Mr. Javed Bukhari
- Mr. Ather Hameed
- Dr. Amjad Nabi
- Mr. Muhammad Zahid

The names of Consultant's Team are given below:

Key Expert	Position	on Name	
KE 1	Project Coordinator	Dr. Mansoor Ahmed Hashmi / Mr. Tariq Altaf	
KE 2	Project Team Leader	Mr. Muhammad Masood Asif / Syed Tajammal Hussain	
1	Quality Assurance	Mr. Javed Munir	
2	Quality Assurance	Mr. Muhammad Masood Asif	
3	Project Engineer	Mr. Adnan Yousaf / Mr. Kanwar Sajid	
4	Accounts Assistant	Mr. Mohsin Malik	
KE 3	Task Team Leader A	Mr. Abdul Khaliq Hashmi	
1	Head Hydrology	Malik Shahrukh Latif	
2	Hydraulics Design Specialist	Mr. Javed Munir	
3	Chief Engineer	Mr. Muhammad Ittfaq	
4	Principal Engineer	Mr. Rizwan Maqsood	
5	Agro-Economics Expert	Mr. Abdul Ghani Randhawa	
6	Senior Economist	Mr. Muhammad Tahir Awan	
7	Geotechnical Expert	Mr. Abdus Salam	
8	Senior Economist	Mr. Amir Hussain Ansari	
9	Senior Engineer	Syed Abbas Ali	
10	Senior Engineer	Mr. Kanwar Sajid	
11	Engineer	Mr. Uzair Bashir	
12	Engineer	Mr. Muhammad Kashif Ali	
KE 4	Task Team Leader B	Malik Shahrukh Latif	
1	Principal Engineer	Mr. Rizwan Maqsood	
2	Monitoring & Evaluation Expert	Mr. Abdul Ghani Randhawa	
3	Senior Economist	Mr. Muhammad Tahir Awan	
4	Senior Engineer	Mr. Kanwar Sajid	
5	Engineer	Mr. Muhammad Qasim	

Key Expert	Position	Name	
6	Engineer	Mr. Rameez	
KE 5	Task Team Leader C	Dr. Mansoor Ahmed Hashmi	
1	Principal Modeller	Mehar Ali Shah	
2	Hydrologist/Modelling Specialist	Mr. Ron Paschier	
3	Modeller/FEWs Specialist	Mr. Dirk Schwanberg	
4	Modeller/Principal Engineer	Mr. Yasir Abbas	
5	Modeller/FEWS Specialist	Mr. Jan Talsma	
6	Senior Engineer	Mr. Muhammad Hasnain Aslam	
7	Senior Engineer	Mr. Omer Farooq	
8	Engineer	Mr. Adnan Yousaf	
9	Principal GIS/Computer Engr.	Mr. Usman Tarar	
10	Principal GIS/Computer Engr.	Mr. Khurrum Ahmad Khan	
11	Senior RS Analyst	Mr. Imran Zafar	
12	Senior RS Analyst	Mr. Safdar Hussain	
13	Senior RS Analyst	Mr. Muhammad Asif Ali	
14	Senior RS Analyst	Mr. Tahir Mahmood Butt	
15	Senior Engineer	Mr. Muhammad Tahir	
16	GIS Expert	Mr. Muntazir Mehdi	
17	GIS Expert	Mr. Humayun Mirza	
18	GIS Expert	Mr. Adil Latif	
19	GIS Expert	Mr. Waseem Saeed	
20	Legal Specialist	Dr. Dil Muhammad	
KE 6	Task Team Leader D	Mr. Zubair Hashmi	
1	Principal GIS Engineer	Mr. Khurrum Ahmad Khan	
2	Senior Database Specialist	Syed Moneeb Ali	
3	Senior Programmer	Mr. Rashid Mahmood	
4	Senior Network Specialist	Mr. Nauman Ali	
5	Business Analyst	Ms. Sadaf Zafar	
6	Web Developer	Mr. Farooq Mushtaq	
7	Web Developer	Mr. Shahzad Ejaz,	
8	Web Developer	Mr. Wajahat Yawar,	
9	Web Developer	Ms. Satwat Bashir	
10	WebGIS Developer	Mr. Mamoon ur Rasheed	
11	WebGIS Developer	Mr. Ghulam Mohyyu Ddin	
12	Graphic Designer	Mr. Faysal Iqbal	
13	Configuration Controller	Syed Imran Raza	
14	Software Quality Assurance	Ms. Amna Rafiq	
15	Software Quality Assurance	Mr. Jahanzeb Ahmed	

LIST OF ABBREVIATIONS/ACRONYMS

ADB	Asian Development Bank
ADP	Annual Development Programme
AJ&K	Azad Jammu and Kashmir
AMSL	Above Mean Sea Level
AWB	Area Water Board
DDMA	District Disaster Management Authorities
DEM	
DR	Digital Elevation Model Discount Rate
DTM	
	Digital Terrain Model
EIRR	Economic Internal Rate of Return
ERC	Emergency Relief Cell
FATA	Federally Administrated Tribal Areas
FDRP	Flood Damages Restoration Project
FEWS	Flood Early Warning System
FFC	Federal Flood Commission
FFD	Flood Forecasting Division
FLA	Federal Line Agencies
FoDP	Friends of Democratic Pakistan
FPL	Flood Protection Levee
FPM	Floodplain Map
FPSP	Flood Protection Sector Project
FR	Frontier Region
GB	Gilgit-Baltistan
GIS	Geographical Information System
GLOF	Glacial Lake Outburst Flood
GoP	Government of Pakistan
GPS	Global Positioning System
HEC-HMS	Hydrological Engineering Centre - Hydrologic Modeling System
IDB	Islamic Development Bank
IFM	Integrated Flood Management
IMF	International Monetary Fund
IPOE	International Panel of Experts
JCRS	Jhelum Chenab Ravi Sutlej
JICA	Japan International Cooperation Agency
KP	Khyber Pakhtunkhwa
Lidar	Laser Illuminated Detection and Ranging
LS	Lump Sum
M&R	Maintenance and Repairing
MBCS	Meteor-burst Based Communication System
MDO	Mangla Dam Organization
MIS	Management Information Systems
NASA	National Aeronautics and Space Administration
NDMA	National Disaster Management Authority
NESPAK	National Engineering Services Pakistan
NFPP	National Flood Protection Plan
NGO	Non-Governmental Organization
NHA	National Highway Authority
NTWC	National Tsunami Warning Center
O&M	Operation and Maintenance

PC	Planning Commission
PCIW	Pakistan Commissioner for Indus Waters
PDMA	Provincial Disaster Management Authority
PID	Provincial Irrigation Department
PMD	Pakistan Meteorological Department
PMPIU	Project Management and Policy Implementation Unit
PST	Pakistan Standard Time
QPF	Quantitative Precipitation Forecast
RS	Remote Sensing
RTUs	Remote Terminal Units
SDLC	Software Development Lifecycle
SOP	Standard Operating Procedure
SoP	Survey of Pakistan
SRTM	Shuttle Radar Topography Mission
SWH	Surface Water Hydrology
TIN	Triangular Irregular Network
ToR	Terms of Reference
UNO	United Nations Organization
WAPDA	Water and Power Development Authority
WB	World Bank
WCAP	Water Sector Capacity Building and Advisory Services Project
WMO	World Meteorological Organization
WRD	Water Resources Division of NESPAK

NATIONAL FLOOD PROTECTION PLAN-IV (NFPP-IV)

EXECUTIVE SUMMARY

ES.1 Introduction

Ministry of Water and Power, Government of Pakistan through Federal Flood Commission (FFC) under Water Sector Capacity Building and Advisory Services Project (WCAP) program engaged National Engineering Services of Pakistan (NESPAK) in association with Deltares of The Netherlands for 'Development of National Flood Protection Plan-IV with the following objectives:

- i. Task-A: Develop 'National Flood Protection Plan-IV to be implemented during next 10 years; 2015-2025 based on innovative and integrated approach incorporating structural and non-structural measures for reducing floods, reducing susceptibility to flood damages and mitigating the flood impacts keeping in view constraints, gaps and lapses in the previous Flood Protection Plans, technical shortcomings and lessons learnt from past major flood events.
- ii. Task-B: Develop a comprehensive inventory of the existing flood protection infrastructure of all regions of Pakistan (four provinces, Gilgit-Baltistan, FATA & AJ&K) constructed so far through various resources (Federal/ Provincial/Foreign Aided) and carry out benefit monitoring and evaluation of flood protection works, constructed under FPSP-I and II.
- iii. Task-C: Carry out Floodplain Mapping & Zoning along all the Indus River and its major tributaries including Kabul and Swat rivers, identify high, medium and low flood risk areas up to district level and prepare River Act for restricting/prohibiting permanent settlements in high and medium flood risk areas.
- iv. Task-D: For the capacity building of Federal Flood Commission, develop a reliable database/information system to store and retrieve required data and enhance data processing techniques for preparation and dissemination of Flood Reports, as approved by the FFC, among the concerned organizations and design a web based interface for effective data sharing with all stakeholders at the federal and provincial levels, including public.

The Consultants commenced their work in June 2013 and submitted Draft reports on Task-A, B and C on January, 2015 and Task-D in February 2015. Thereafter, detailed discussions were held with WCAP, FFC, Provincial Irrigation Departments, PMD, WAPDA, NDMA and other stakeholders to obtain their suggestions for incorporation in the National Flood Protection Plan-IV. The Plan consists of the following set of reports:

- National Flood Protection Plan-IV (*this Report*)
- Task-A: Development of National Flood Protection Plan-IV (NFPP-IV) and PC-I
- Task-B: Development of Inventory of Flood Works, and Benefit Monitoring and Evaluation of Flood Protection Works
- Task-C: Floodplain Mapping and Zoning
- Task-D: Automation of Flood Situation Monitoring and Reporting

ES.2 Flood Mechanics, 2010 Flood and Flood Damages

In 2010, Pakistan was hit by one of the worst natural disasters - floodwaters inundated 38,600 km² area in all four provinces and affected an estimated 20 million people, mostly by destruction of property, infrastructure and lands of livelihood, with a death toll close to 2,000.

This flood event began in late July 2010, resulting from heavy monsoon rains in the Khyber Pakhtunkhwa, Lower Punjab, Sindh and Balochistan regions. The heavy monsoon rain in the catchment area of the Indus River was the immediate cause of this catastrophic flood. The 2010 flood was caused by a freak combination of disastrous weather events. Keeping in view the topographic features and atmospheric circulation patterns, jet stream with easterly monsoon trough resulted in prolonged wet spell over northern Khyber Pakhtunkhwa and upper parts of Punjab. Hot & very humid weather prevailed over upper parts of the country during four days (July 24th – 27th, 2010) resulting high degree of turbulence over the area. With the interaction of western cold air-mass, the occlusion took place. The vortex formation was further accentuated by the topographical features like north-west and south-eastern Himalayan range on one side and north-east and south-west Suleiman range on the other, allowing the air mass to be trapped and rise vertically due to orography. The monsoon storm track of 2010 super flood is shown in Figure ES.1.

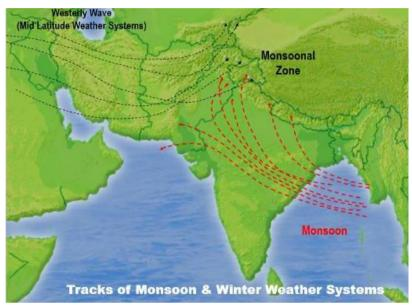


Figure ES.1: Storm Track of 2010 Super Flood¹

NASA studied the weather patterns causing the 2010 Flood and came up with an interesting explanation by its two scientists that Russian wildfires which occurred at the same time as 2010 floods in Pakistan were caused by stagnant weather pattern in the atmosphere—known as a blocking event—that prevented the normal movement of weather systems from west to east. Hot, dry air masses became trapped over large parts of Russia. The blocking also created unusual downstream vortices and wind patterns. Clockwise atmospheric circulation near the surface brought cold, dry Siberian air into the subtropics, where it clashed with the warm, moist air being transported northward with the monsoon flow. The result was torrential rain in northern Pakistan. Although the heat wave started before the floods, both events attained maximum strength at approximately the same time. Lau's team concluded that Pakistan's floods were triggered by the southward penetration of upper level disturbances from the atmospheric blocking, and amplified by heating and monsoon moisture from the Bay of Bengal. La Niña conditions made the tropics more receptive by providing abundant moisture.

Whatever the cause of the 2010 Flood, the resulting damages of about \$10 billion were unprecedented in scale and magnitude-they were nearly half the cumulative total damages in the last 60 years. The extent of damages is all the more intriguing as total flooded area during was less than the floods of 1956, 1973, 1976 and 1992. A comparison of GIS maps of

¹Source: Pakistan Meteorological Department (PMD)

1998 and 2014 solved the mystery. The growth of villages and settlements in the floodplains (Figure ES.2), almost twofold in 15 year period, along with development of roads and other infrastructure at increased cost, caused the flood damages to rise to this level and brought home the point that in order to reduce flood damages, the activity in the floodplains must be regulated as is done worldwide. This problem is further exacerbated by willful encroachment of active floodplain by politically influential people who construct bunds around the encroached land thereby reducing the waterway and increasing its erosive velocity. The breach of Tori bund below Guddu was caused by the restrictive waterway exactly opposite to the private bund (Figure ES.3) which deflected the floodwaters to Tori bund causing the breach, causing extensive flooding in Balochistan and Sind.

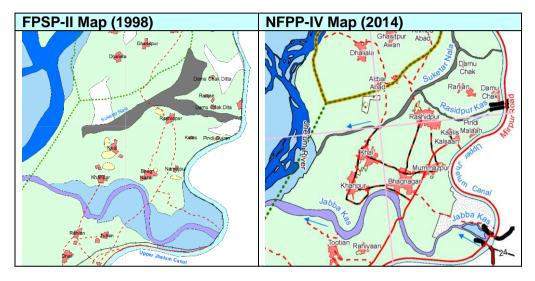


Figure ES.2: Comparison of Land Use Map in Floodplain in Years 1998 and 2014

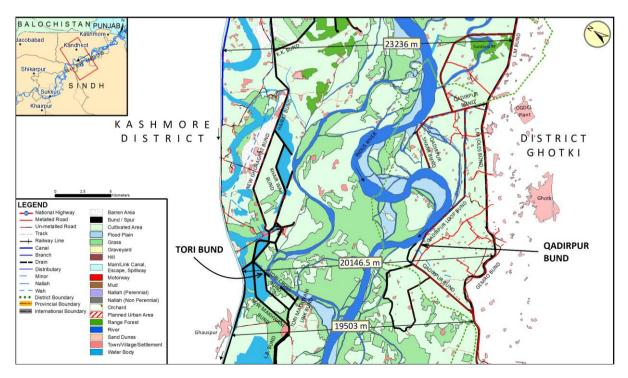


Figure ES.3: Waterway Constriction below Guddu Barrage due to Qadirpur Bund

Another aspect of the 2010 flood was that it came without warning. The flood early warning system (FEWS) developed under FPSP-II did not cover the Kabul and Swat River basins and the PMD weather radars also did not cover the western and northern part of Pakistan, therefore the communities living along these rivers were caught unawares resulting in heavy loss of life and property.

It is obvious from lessons learnt of 2010 flood and later floods of 2011, 2012, 2013, 2014, that the traditional approaches of controlling floods through structural measures alone is not sufficient and a more comprehensive, innovative measures need to be adopted to minimize flood damages in the future.

ES.3 Planning Strategy for Developing Integrated Flood Management Plan

The planning strategy for development of National Flood Protection Plan-IV, in line with the current practices worldwide, is focused on integrated flood management planning laying more emphasis on the non-structural measures, like reservoir operations, flood forecasting and early warning, flood risk zoning, watershed management, flood proofing and insurance, disaster management and other measures, aimed at mitigating flood damages rather than completely controlling floods- an impossible task as experienced worldwide. However, considering the uniqueness of Indus Basin with its large integrated network of dams, barrages and canals, which is the lifeline of agriculture economy of the country, the protection of this infrastructure as wells as the irrigated area that it feeds and which has been the focus of previous three Flood Protection Plans, the maintenance, up-gradation and in some cases new construction especially in light of 2010 floods, has not been ignored. In order to address these two issues, the need for an Integrated Flood Management Plan cannot be over emphasized and the Draft National Water Policy reflects this in the following manner:

- Construction of flood protection facilities and maintenance of existing facilities
- Review of design and maintenance standards of existing facilities
- Establishment and promotion of flood zoning and enforcement of appropriate land use
- Optimized reservoir operating rules
- Improved and updated flood manuals
- Effective use of nonstructural measures
- Creation of flood response plans

The above guidelines have been adopted while formulating the Plan.

ES.4 Integrated Flood Management Plan

Integrated flood management should appropriately address both structural and nonstructural measures. Construction of dams, dikes levees etc., reduce the flooding while flood forecasting and warning can reduce the extent of damage caused by floods. An effective integrated flood management plan involves a holistic approach consisting not only of structural and nonstructural measures, but a vertical and horizontal integration between various stakeholders consisting of government departments (national, provincial, local), NGOs, relief agencies, local communities, flood affectees, funding agencies and others. NFPP-IV attempts to address all the above issues which is reflected in the Investment Plan for next 10 years.

Structural and non-structural measures help in accomplishing different strategies involved in Integrated Flood Management as given in Table ES-1.

Strategy	Options	Category	
	Watershed management	Non-structural Measure	
Poducing Flood	Dams and reservoirs	Structural & Non-structural Measure	
Reducing Flood	High flow diversions	Structural & Non-structural Measure	
	Channel improvement	Structural & Non-structural Measure	
	Flood Forecasting and Early Warning	Non-structural Measure	
Reducing Susceptibility to	Strengthening of existing rain and river gauging network	Non-structural Measure	
Damage	Floodplain regulation	Non-structural Measure	
Dumago	Construction of flood protection and river training works i.e. levees, dikes, spurs etc.,	Structural Measure	
	Information and education	Non-structural Measure	
Mitigating the	Disaster preparedness	Non-structural Measure	
Flood Impacts	Post- flood recovery	Non-structural Measure	
	Flood insurance	Non-structural Measure	

Table ES-1: Non-structural and Structural Measures in Integrated Flood Management

ES.5 Category-wise Investment Plan for Next 10-Years; 2015-2025

Flood Protection Investment Plan has been prepared in detail, keeping in view the needs/requirements, with respect to flood protection, of four (4) provinces, FATA, Gilgit-Baltistan, Azad Jammu and Kashmir and various departments/organizations of the country. The total cost of next 10 years Flood Protection Plan is proposed to be Rs. 332,246 million with Rs. 290,919 million for structural measures and Rs. 41,327 million for non-structural measures. A category-wise summary is presented in Table ES-2.

Table ES-2: Category-wise Summary of Cost for Structural and Non-structural Measures

Description		Cost in Million Rupees		
		Phase-I	Phase-II	Total
		(First 5 Years)	(Last 5 years)	(10-years)
I. St	ructural Measures			
1.	Construction of Proposed Flood Protection Works.	91,743	102,944	194,687
2.	Flood Management Structures Across Hill Torrents and Flood Generating Nullahs.	26,371	30,326	56,697
3.	Feasibility & Detailed Design Studies of Barrages and Hydraulic Structures.	1,500	-	1,500
4.	Master Planning, Feasibility Studies, and Detailed Designing Studies.	3,000	-	3,000
5.	Physical Hydraulic Model Study for Major Railway Bridges and Improvements of Existing Flood Protection Facilities of Pakistan Railway.	450	-	450
6.	Physical Hydraulic Model Study for Selected Reaches of Major Rivers.	200	-	200
7.	Measures for GLOFs & Land Sliding in Hilly Areas.	1,000	-	1,000
8.	Remodeling & Proper Maintenance of Drainage System.	9,763	-	9,763
9.	Coastal Flood Protection Works.	1,622	-	1,622

Cost in Million Rupees					
	Description	Phase-I (First 5 Years)	Phase-II (Last 5 years)	Total (10-years)	
10.	Flood Mitigation, Channelization and Execution of the Lai Nullah Project (Only Flood Component).	16,000	-	16,000	
11.	Studies for Proper Town Planning in Future and Improving the Existing Storm Drainage System of Urban Areas.	1,000	-	1,000	
12.	Provision of Annual Funds under Provincial ADPs for Flood Fighting Activities during Flood Season and Procurement & Repair of Flood Fighting Equipment & Machinery under PIDs.	5,000	-	5,000	
	Sub-Total (I)	157,649	133,270	290,919	
II. N	on-structural Measures				
1.	Up-gradation & Expansion in Existing Flood Forecasting and Warning System of PMD.	4,505	9,495	14,000	
2.	Up-gradation, Installation and Expansion in Existing Gauging System of WAPDA.	2,297	-	2,297	
3.	Study to be Conducted for Removal of Encroachments in major Rivers & Hill Torrents and Procurement of LiDAR's.	750	-	750	
4.	Study and Implementation Cost for Development of Watershed Management in Upper Catchment Areas of Rivers & Hill Torrents.	4,500	-	4,500	
5.	Disaster Management Activities by NDMA, Rescue and Relief.	6,500	11,820	18,320	
6.	Study for Drought Management	50		50	
7.	Feasibility/Technical Studies for Ramsar Sites.	30	-	30	
8.	Capacity Building for All Institutions Dealing with Flood Management in the Country.	1,380	-	1,380	
	Sub-Total (II)	20,012	21,315	41,327	
	Total (I+II)	177,661	154,585	332,246	

ES.6 Department / Area-wise Selected Number of Schemes and Estimated Costs

As a part of Flood Protection Investment Plan for next 10 years, out of total 908 flood protection schemes/works proposed by the provincial and federal departments/agencies, 596 schemes were selected based on technical and economic criteria like location, engineering feasibility, flood mitigation impact, capital costs, O&M costs, benefits, etc. Department/Area-wise selected schemes and their cost estimates are provided in Table ES-3.

Sr.	Departments / Federal	PI	hase-l	Ph	ase-ll	
Sr. No.	Agencies	No. of Schemes	First 5 Years	No. of Schemes	Last 5 Years	Total
1	Punjab Irrigation Department	52	23,350	LS	53,286	76,636
2	Sindh Irrigation Department	51	21,351	14	3,302	24,653
3	Khyber Pakhtunkhwa Irrigation Department	72	20,000	LS	70,916	90,916
4	Balochistan Irrigation Department	259	17,700	134	5,766	23,466
5	Gilgit-Baltistan Region	29	1,932	-	-	1,932
6	FATA Irrigation & Hydel Power	72	3,098	-	-	3,098
7	AJ&K Irrigation & Small Dams	47	3,561	-	-	3,561
	Sub-Total	582	90,992		133,270	224,262
8	PMD (6 Nos. Projects/Studies)	-	4,505	-	9,495	14,000
9	WAPDA (6 Nos. Projects/Studies)	-	2,297	-	-	2,297
10	NHA (8 Nos. Studies)	-	-	-	-	-
11	Climate Change Division (4 Nos. Studies)	-	30	-	-	30
12	National Disaster Management Authority (4 Nos. Projects/Works)	-	6,500	-	11,820	18,320
13	Pakistan Railways (Bridges + Bunds Improvements)	-	450	-	-	450
	Total		104,774		154,585	259,359

Table ES-3: Summary of Selected Projects/ Schemes for NFPP-IV

ES.7 Short Term, Medium Term and Long Term Measures

NFP-IV consists of Short Term Measures (1-3 years), Medium Term Measures (4-6 years) and Long Term Measures (7-10 years). There are certain flood protection schemes which should be implemented on top priority basis in order to reduce the threat of impending floods in near future. Some critical feasibility studies also need to be conducted on Top Priority basis for storage/delay action dams along with procurement of Radar and telemetry equipment. List of investments under these categories is provided in Table 18.

ES.8 Yearly Funding Requirements for Implementation of National Flood Protection Plan-IV

Keeping in view the priority of works, expected starting date and completion of projects/schemes/studies etc., phasing of investment over next 10 years has been determined for implementation of NFPP-IV. The cost for each activity during each of 10 years have been summed up to determine financial requirements to be arranged. Based on total investment requirement of Rs. 332,246 million, per year financial requirements have been estimated as Rs. 33,000 million for each of next 10 years from 2015-16 to 2024-25.

ES.9 Important Recommendations

Some of the important recommendations are given below for effective implementation of National Flood Protection Plan-IV for the next 10 Years:

i. Major reservoirs need to be constructed on priority basis to help in flood mitigation, preserve the flood water for overall irrigation system but for control releases downstream of Kotri to check seawater intrusion besides many other benefits.

- ii. Existing reservoir Standing Operating Procedures (Revised in 2015 by FFC) for major reservoir to be implemented to ensure efficient control of floods in order to provide maximum relief to downstream areas.
- iii. Rehabilitation and enhancement of flood passing capacity of barrages and bridges needs special attention for their immediate execution.
- iv. Adequate conveyance capacity within the river and urban channels needs to be restored by removing bottle necks and encroachments.
- v. Analysis indicate that small dams have substantial potential in mitigating flood peaks from their respective catchments. It is recommended to consider construction of various small dams in KP, AJ&K, Punjab and Balochistan for cumulative impact on flood mitigation from flash flooding. The pre-feasibility/feasibility studies on these dams may be taken-up by the provincial governments from their own resources.
- vi. Flood Early Warning System needs to be up-graded on immediate basis for inclusion of catchment area upstream of Tarbela dam, updating of existing river and floodplain geometry, study on Radar calibrations, enhancement in reliability of Quantitative Precipitation Forecast (QPF) through meteorological studies and training of PMD professionals. Reliable and accurate QPF estimate can enhance lead times for forecast of flash floods.
- vii. Expansion and up-gradation of existing gauging network, Radar network, telemetry network under PMD and WAPDA should be undertaken.
- viii. Repairing, strengthening and up-gradation of existing flood protection works need to be carried out on immediate basis through provincial resources to protect the population and infrastructure against flood threat. Operation and Maintenance (O&M) of existing flood infrastructure is a key issue which is sole responsibility of provinces. It is highly recommended that provinces take concrete steps towards O&M by providing adequate and timely resources. Water charges may be enhanced initially to at least Rs. 1,500 per acre (as recommended by Friends of Democratic Pakistan (FoDP) assembled after 2010 floods), yielding an annual revenue of Rs. 33 billion for 22 million acres of Punjab alone.
- ix. Conduct comprehensive studies for all existing breaching sections to ascertain their effectiveness and possible flow paths, flow depths, velocities and inundation extents of breach flood flows.
- x. Formulate and implement watershed management policy for re-forestation, soil conservation and improvement in land use in the watersheds and carry out necessary legislation at national level as well as provincial level.
- xi. 'River Act' for the rivers floodplains has been formulated during current NFPP-IV studies keeping relevant stakeholders on board and there is strong need to implement the 'River Act' in its real sense and spirit for removing encroachments, permanent settlements and undue developments in the floodplains so that flood damages can be reduced.
- xii. Provinces, NDMA, PDMAs, DDMAs and district management etc., should play active role through workshops, electronic and print media to create awareness in flood prone communities for preparing them to fight against floods. Awareness campaigns for removal of encroachments and un-planned developments in floodplain areas should be initiated.

xiii. Institutional reforms, capacity building and training of FFC, PIDs, NDMA, PDMAs, and other related departments/agencies/organizations is recommended on priority basis.

ES.10 Compliance of CCI Recommendations

The basic objective of NFPP-IV is aimed at improving country-wide comprehensive flood management planning, implementation and monitoring to essentially achieve flood management objectives during next ten (10) years, 2015-16 to 2024-25. An important aspect in development of NFPP-IV is the contribution and consent of all stakeholders (Provinces and Federal Line Agencies) were conducted to share findings of the study. The plan was prepared with category wise breakdown into structural and non-structural measures worked out as;

Structural Measures	Rs. 290.919 Billion
Non-Structural Measures	<u>Rs. 41.327 Billion</u>
Total	Rs. 332.246 Billion

After the 18th Amendment, it is necessary for Ministry of Water & Power that NFPP-IV shall be present in the meeting of CCI and get approval for implementation. In the two meetings of CCI forum (held on February 29 & March 25, 2016) the following recommendations were given for NFPP-IV;

- A steering Committee will be established to oversee and monitor implementation of the Plan and provide policy guidelines;
- Third party verification will be carried out for all the works in order to ensure transparency in implementation;
- A study will be undertaken to determine suitable interventions for drought management; and
- Entire cost of the plan may be borne by the Federal Government-CCI to decide about the funding mechanism.

With inclusion of above mentioned recommendations in NFPP-IV, the Honorable Prime Minster of Pakistan recommended to constitute a committee comprising Minister for Water & Power and Minister for Climate Change to consider Provincial reservations before finalization and approval of NFPP-IV.

To proceed with approval process of NFPP-IV, a meeting was held at Ministry of Water & Power, Islamabad on May 4, 2016 attended by high Officials under chairmanship of Honorable Federal Minister for Water and Power to review suggestions of the provincial governments. It was decided that a team will visit provincial capitals for last round of consultative meetings to finalize priority and cost of flood protection schemes for incorporation in NFPP-IV.

The constituted team visited Quetta, Peshawar, Karachi and Lahore during the month of May & June 2016. During the visits, additional number of flood protection schemes was proposed by all provinces plus NDMA & PMD to be included in NFPP-IV. The additional total costs were worked out to be 154.585 billion rupees. This additional cost is also important and therefore, it has been proposed to consider the additional demand raised by the stakeholders in Phase-II of plan implementation as per recommendations of Ministry of Water and Power on February 10, 2017 (details given in Section 6).

NATIONAL FLOOD PROTECTION PLAN-IV (NFPP-IV)

1 INTRODUCTION

1.1 Background

The super flood of 2010 in Indus River caused unprecedented damage of US\$10 billion², which is nearly half of the cumulative damage of US\$19 billion in the cumulative 64 years period of 1950-2014. This event coupled with successive flood events in 2011, 2012, 2013 & 2014 and equally disastrous flood events globally not only raised the deep concerns about the perceived effects of Global Warming and Climate Change but also exposed the inadequacy and ineffectiveness of traditional approaches alone to control floods, flood management and mitigation of flood damages. This realization has given birth to the idea of an Integrated Flood Management Approach which emphasizes, in addition to structural measures, the use of a broad range of non-structural measures consisting of flood warning, floodplain land use legislation, organizational roles down to local level, flood insurance, community participation etc., with the sole purpose of reduction of flood damages from future unavoidable flood events of greater magnitudes.

Federal Flood Commission (FFC) formulated National Flood Protection Plans (NFPPs) I, II and III in years 1978, 1988 and 1998, respectively in recognition of the impact of floods on the socio-economic conditions and the need for continuous and uninterrupted efforts for solution of the problems.

The focus of NFPP-I (1978) and NFPP-II (1988) was on construction of flood protection embankments, bunds, spurs etc., in vulnerable reaches in rivers, cities and locations of key installations and infrastructure. NFPP-III (1998) shifted the focus to non-structural measures which included institutional reforms and strengthening, development of flood protection works, development of flood early warning and floodplain mapping and zoning. In view of huge flood damages of 2010 flood, the focus of NFPP-IV is both on non-structural measures with provision for restoration and maintenance of existing flood protection works. However, key areas where need for new flood protection works are identified have been considered for construction.

1.2 Engagement of Consultants and Main Tasks

The formulation of National Flood Protection Plan-IV aims at improving country-wide comprehensive flood management planning, implementation and monitoring to achieve flood management objectives. Ministry of Water and Power, Government, of Pakistan through Federal Flood Commission under WCAP program engaged National Engineering Services of Pakistan in association with Deltares of The Netherlands for 'Development of National Flood Protection Plan-IV and related Studies to enhance the Capacity Building of Federal Flood Commission. The following four (4) distinct tasks were assigned:

- I. Task-A: Development of National Flood Protection Plan -IV (NFPP-IV) and PC-I Develop a National Flood Protection Plan-IV (NFPP-IV) and umbrella PC-I for next 10 years based on integrated and innovative approaches and technical shortcomings and lessons learnt in the past major flood events;
- II. Task-B: Development of Inventory of Flood Works, and Benefit Monitoring and Evaluation of Flood Protection Works

²Annual Flood Report, 2014, FFC, Islamabad.

Develop a comprehensive inventory of the existing flood protection infrastructure of all regions of Pakistan (four provinces, Gilgit-Baltistan, FATA & AJ&K) constructed so far through various resources (Federal/ Provincial/Foreign Aided) and carry out benefit monitoring and evaluation of flood protection works, constructed under FPSP-I and II.

III. Task-C: Floodplain Mapping and Zoning Carry out Floodplain Mapping & Zoning along all the Indus River and its major tributaries (Kabul, Swat, Jhelum, Chenab, Ravi & Sutlej) and prepare River Act for restricting/prohibiting permanent settlements in high and medium flood risk areas (Provinces to enact River Act);

IV. Task-D: Automation of Flood Situation Monitoring and Reporting

Develop a reliable database/information system to store and retrieve required data and enhance data processing techniques for preparation and dissemination of Flood Reports, as approved by the FFC, among the concerned organizations and design a web interface for effective data sharing with all stakeholders at the federal and provincial levels, including public.

The Consultants commenced their work in June 2013 and submitted Draft reports on Task-A, B and C on January, 2015 and Task-D in February 2015. Thereafter, meetings and detailed discussions were held with WCAP, FFC, PIDs, PMD, WAPDA, NDMA and other stakeholders to obtain suggestions to be incorporated in the National Flood Protection Plan-IV. Subsequently, NFFP-IV and reports on all the four (4) tasks have been revised and are presented in the format comprising the following set of reports:

- National Flood Protection Plan-IV (*this Report*)
- Task-A: Development of National Flood Protection Plan-IV (NFPP-IV) and PC-I
- Task-B: Development of Inventory of Flood Works, and Benefit Monitoring and Evaluation of Flood Protection Works
- Task-C: Floodplain Mapping and Zoning
- Task-D: Automation of Flood Situation Monitoring and Reporting

This report 'National Flood Protection Plan-IV' is the outcome of Task-A studies and provides a short summary on various issues related to NFPP-IV, financial investment for next 10 years and findings along with recommendations for its effective implementation. The reader can find more details on different topics in the reports on Task-A, Task-B, Task-C and Task-D.

1.3 Flood Mechanics and History of Floods in Pakistan

1.3.1 Flood Mechanics

Pakistan's major rivers; Indus and its tributaries; Jhelum, Chenab, Ravi and Sutlej rivers originate from the northern mountains of Himalaya, Karakoram, Hindukush and Kashmir ranges and drain one by one into another and finally fall into Indus River creating the Indus River Basin (IRB). Indus River is the twelfth largest river in the world and a major transboundary river in Asia.

Physiographic variation results in different types of flooding like flash, riverine, glacial lake outburst, coastal and urban flooding. Northern areas of Pakistan are distinguished by high slopes and elevations associated with Himalayan and Karakorum ranges which lead to flash flooding in foothills and Glacial Lake Outburst Flood (GLOF) in the upper areas. The western extents of Pakistan with Afghanistan and Iran also experience flash flooding due to Suleiman ranges in Potowar Plateau and many other mountain ranges in Balochistan Plateau.

The flood mechanics for different types of floods in country are briefly defined below:

Riverine Floods

The floods in rivers are generally caused by heavy concentrated rainfall in the upper catchments, during the monsoon season (July through September), which is sometimes augmented by snow melt flows. Monsoon currents originating in the Bay of Bengal and resultant depressions often result in heavy downpour in the Western Himalayan foothills which occasionally produce destructive floods in one or more of the main rivers of the Indus system.

The monsoon season is characterized by the occurrence of general south-west monsoon current. A series of tropical depressions develop at the head of the Bay of Bengal and move in a north-westerly direction over northern India and enter Pakistan. The monsoons gain strength until July, remain constant to the end of August, and then begin to slacken. The monsoon-current reaches Pakistan in beginning of July and is well established by the middle of that month. In some years, the monsoon remains active even in September. The Sutlej and Ravi Rivers are the first to be affected and generally receive the heaviest rains in their catchments. The intensity decreases steadily to the north-west along the foot-hills of the Western Himalayas. The upper part of the Indus River basin receives the least contribution from the monsoon rains.

Flash Floods in Hill Torrents

Flash floods in the hill torrents occur primarily in mountainous, semi-mountainous regions and in adjoining piedmont. It can also be described as sudden severe increase in the flow of river/stream water within short interval of time (6 hours of causative event). There are thirteen (13) major hill torrent areas of Pakistan which are highly vulnerable towards flood damages. Historic flood events due to high intensity rainfall over Kirther and Koh-e-Suleman hill ranges resulted in huge damages.

Coastal Floods

Weather and tidal conditions can increase sea levels that result in flooding along coastal areas. The cause of such a surge is generally a severe storm or cyclonic activity in Arabian Sea. The storm wind pushes the water up and creates high waves. Winds generated from tropical storms and hurricanes or intense offshore low pressure systems can drive sea water inland and cause significant flooding. The Makran Coast of Balochistan and south-eastern Sindh experienced such coastal floods from tropical cyclones from Arabian Sea.

Urban Floods

Flooding in urban areas can be caused by flash floods, or coastal floods, or river floods, but there is also a specific flood type that is called urban flooding. Urban flooding is specific in the areas that lack drainage of storm water.

High intensity rainfall can cause flooding, when the city drainage system does not have the adequate capacity to drain away the runoff generated through concentrated rains. Urban floods are a great disturbance for daily life in the city. During periods of urban flooding, streets can become swift moving rivers, while basements can become death traps as they fill with water. Urban floods are being experienced in Pakistan cities, especially in monsoon season-having high population density (Karachi, Lahore, Faisalabad, Multan, Hyderabad, etc.,) with unplanned, clogged, encroached and undersized drainage systems.

Glacial Lake Outburst Floods

Glacier outburst floods may be broadly defined as the sudden release of water stored either within a glacier or dammed by a glacier. Outburst floods have been reported in all glaciated regions of the world and may be triggered by:

- The sudden drainage of an ice-dammed lake below or through an ice dam;
- Lake water overflow and rapid fluvial incision of ice, bedrock or sediment barriers occur; or
- The growth and collapse of sub-surface reservoirs.

Due to their high and rapid discharge, the outburst floods originating from high mountain glaciers have devastating impacts on downstream communities. The areas of Gilgit-Baltistan region many times experienced glacier outburst floods. A detail on historic GLOF events is given in Task-A report.

1.3.2 History of Floods

History of floods in the region is quite long. Since independence, numerous major floods event occurred that caused tremendous damages to the economic growth. Some of these floods in the years 1950, 1955, 1956, 1959, 1973, 1976, 1978, 1988, 1992, 1994, 1995, 2010, 2011, 2012, 2013 and 2014. All these floods were caused due to heavy rainfall in the catchments of Indus River and its major tributaries. Historic storm tracks are shown in Figure 1. Some of the most recent floods that occurred in last five (5) years that is in 2010, 2011, 2012, 2013 and 2014 are briefly described in the following paragraphs;

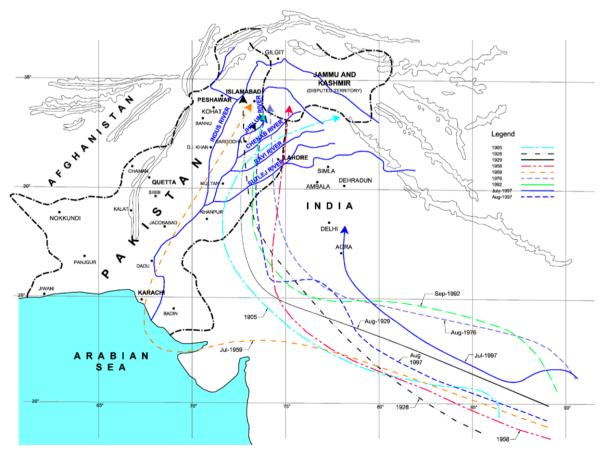


Figure 1: Historical Storm Tracks

In 2010, Pakistan was hit by its worst natural disaster - floodwater inundated up to one fifth of the country (approximately 160,000 km²) and affected an estimated 20 million people, mostly by destruction of property, infrastructure and lands of livelihood, with a death toll close to 2,000.

This flood event began in late July 2010, resulting from heavy monsoon rains in Khyber Pakhtunkhwa, Lower Punjab, Sindh and Balochistan regions. The heavy monsoon rain in the catchment area of the Indus River was the immediate cause of this catastrophic flood. 2010 flood was caused by a freak combination of disastrous weather events. Keeping in view the topographic features and atmospheric circulation patterns, jet stream with easterly monsoon trough resulted in prolonged wet spell over northern Khyber Pakhtunkhwa and upper parts of Punjab. Hot & very humid weather prevailed over upper parts of the country during four days (July 24th - 27th, 2010) resulted in a high degree of instability over the area.

With the interaction of western cold air-mass, the occlusion took place. The vortex formation was further accentuated by the topographical features like north-west and south-eastern Himalayan range on one side and north-east and south-west Suleiman range on the other, allowing the air mass to be trapped and rise vertically due to orography. The monsoon storm track of 2010 super flood is shown in Figure ES.1.

Second wave initially started due to a cloud burst in the catchments of Indus in Jammu and Kashmir around 0100–0300 PST on 6th August, 2010 leading to flash flood and mud slides over the region. According to synoptic analysis, the monsoon trough at the mean sea level lay to the south of its normal position on 4th and 5th August 2010. There was a cyclonic circulation in lower levels over west Rajasthan and neighborhood. A well-marked low pressure area lay over northwest Bay of Bengal on 5th and over north Orissa and neighborhood on 6thAugust. Under the influence of these systems, strong southeasterly winds with speed of 15-20 knots (28-30 km/hr) prevailed over western Himalayan region causing influx of moisture over the region. Similar heavy rainfall was also recorded in the months of July and August in GB and AJ&K areas. Table 1 shows the comparison of rainfall recorded in this area with the mean rainfall at various stations of northern parts of Pakistan.

Station	Mean July Rainfall	Total July 2010 Rainfall	Daily Rainfall July 2010 (mm)			Total Rainfall for Three	% of July Rainfall over
	(mm)	(mm)	28 th	29 th	30 th	Days (mm)	Three Days
1	2	3	4	5	6	7	8
Cherat	97	388	33	257	81	371	96
Chitral	152	63	6	41	13	60	95
Dir	154	317	57	149	0	206	65
Lower Dir	93	295	0	192	71	263	89
Drosh	372	101	23	61	15	99	98
Kalam	56	105	14	84	0	98	93
Kohat	N/A	345	0	233	29	262	76
Mirkhani	364	44	0	27	15	42	95
Parachinar	117	245	20	21	20	61	25
Peshawar A/P	46	402	N/A	274	59	333	83
Peshawar City	58.3	294	N/A	204	22	226	77
Risalpur	37	433	5	280	121	406	94
Saidu Sharif	124	471	44	187	103	334	71

 Table 1: Comparison of 2010 Monsoon Rainfall with Mean Rainfall in

 Northern Parts of Pakistan

A continuous interaction of westerly wave with monsoon system resulted in extreme precipitation in the form of rain that continued to fall till 30th July and then in August, which

produced huge runoff so much that the rivers and hill torrents swelled out of their flood channels and inundated the nearby populated areas, destroyed houses, infrastructure and agriculture lands. Resultantly, the Swat and Kabul rivers swelled to such heights that every bridge on these rivers and its tributaries was overtopped. The approach roads to many bridges were also washed away.

The Indus River experienced two distinct back-to-back flood peaks in the reach between Jinnah and Taunsa barrages, with an average lag time of about 5–6 days. The lag time between the peaks varied from 10 days in the upper river reaches to 3 days in the lower river reaches. The two peaks merged at Kotri Barrage, the most downstream structure on the Indus River. The 2010 Flood inundation areas are shown in Figure 2.

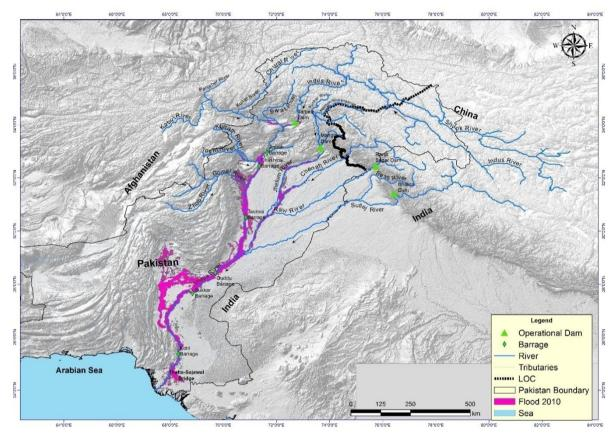


Figure 2: Inundation Areas during 2010 Flood in Indus River System

The peak discharges recorded in western rivers during 2010 flood season were very high as compared to highest recorded floods. A comparison of historical maximum flood peaks viza-viz 2010 maximum flood peaks at control structures are given in Table 2.

River	Irrigation Control Structure	Peak Discharge 2010 (m³/sec)	Historic Highest Discharge (m³/sec)
Swat **	Amandara Headworks	7,646	4,813
	Munda Headworks	8,495	4,955
Chitral	Chitral	2,266	1,633 *
Kabul	Nowshehra	12,708	9,808
Indus	Tarbela Dam	23,585	22,653
	Jinnah	26,541	25,966
	Chashma	29,351	22,115

Table 2. Com	aricon of Historia	Elood Books d	luring 2010 with	Highast Pasards
Table 2. Com		, FIUUU Feaks u	uring 2010 with	Highest Records

River	Irrigation Control Structure	Peak Discharge 2010 (m³/sec)	Historic Highest Discharge (m³/sec)	
	Taunsa	27,180	22,330	
	Guddu	32,523	33,300	
	Sukkur	32,022	32,875	
	Kotri	27,319	27,778	
Bara	Jhansi Post	447	233 *	
Kurram	Thal	414	315 *	
Gomal	KhajuriKatch	941	900 *	
	KotMurtaza	1,460	992 *	
Kaha	Darrah	2,265	3,355 *	

Source: Federal Flood Commission and WAPDA *: Daily Maximum **: Indus Basin Floods, ADB Report, 2013

On the Indus River, the water flow into the Tarbela Reservoir was 23,585 m³/sec (833,000 ft³/sec) equivalent to a flood event with a return period estimated at more than 3,000³ years. However, the flood inflow was within the design capacity of the dam, which was constructed to handle the Probable Maximum Flood (PMF). The observed peak outflow of 17,104 m³/sec at Tarbela indicates that the reservoir-routing effect had reduced the flood peaks by 28% (6,541 m³/sec). At Jinnah barrage, a flood peak of 26,541 m³/sec was observed, and an estimated 4,287 m³/sec of discharge passed through the designed breach section upstream of the barrage. These figures indicate a total flood peak of 30,828 m³/sec at Jinnah Barrage, which corresponds to 117 years return period flood and is about 15% higher than the barrage's design capacity of 26,900 m³/sec.

At Chashma Barrage, the flood peak of 29,351 m³/sec (a return period of 170 years) topped the barrage's design capacity of 26,990 m³/sec. This flood peak at the barrage was the highest since its construction in 1971, and nearly 10% higher than its design capacity. However, the flood passed through the structure without significant damage. Further downstream, Taunsa barrage sustained the worst flood damage in Punjab province. Out of a total flood peak of 30,724 m³/sec (1,085,160 ft³/sec), 27,185 m³/sec passed through the barrage structure. An estimated additional discharge of about 3,539 m³/sec (125,000 ft³/sec) passed through the natural breach section. This was higher than 100 years return period flood by about 14%; however, it was lower than the barrage's design capacity of 31,149 m³/sec (1,100,000 ft³/sec). The flood peak at Guddu barrage remained within the design capacity as well, but the design capacity of Sukkur barrage was exceeded by about 26% and that of Kotri barrage by 10%.

During the 2010 flood, Tarbela Reservoir attenuated its peak inflow discharge of 23,585 m³/sec to 17,104 m³/sec (833,000 ft³/sec to 604,100 ft³/sec) at outlets. A review of SOPs for operation of Tarbela reservoir is needed to see if more attenuation than 28% was possible. Similarly, Mangla Reservoir, on the Jhelum River, attenuated its peak inflow of 8,665 m³/sec to 6,428 m³/sec at the outlet. Tarbela Reservoir reduced its flood peak by 28% and Mangla Reservoir by 25%, thereby playing a major role in lowering the downstream flood peaks.

NASA Report on 2010 Flood

The Asian monsoon is one of the world's most studied weather patterns. Sunlight warms the land surfaces of Central Asia, and the warm surface air rises into the atmosphere. This updraft draws in cooler, moister air from over the Indian Ocean. The Himalayas supercharge this convection process by blocking air masses from migrating into central Asia. Instead, the moist air masses rise, cool, and condense the water into rain.

³Estimated during NFPP-IV studies

In 2010, this pattern went awry over Pakistan. Over and over again, the rainstorms dwarfed the heaviest rainfall events from the previous, more typical summer. July rainfall in Peshawar, for instance, was up 772 percent from normal, according to the Pakistan Meteorological Department. August rainfall in Khanpur was up 1,483 percent.

The relentless rain had a handful of causes. For one, the global La Niñaevent—which drenched Australia and other Pacific and Indian Ocean locations in late 2010 and early 2011—actually started around the time of the 2010 monsoon. La Niña warms both water and air masses, increasing the amount of moisture that can be carried in the atmosphere.

While La Niña increased the chance of rain events, it did not necessarily increase the intensity and unusual persistence. Instead, some meteorologists speculated in late 2010 that the jet stream might have set the stage for floods in Pakistan, as well as the summer of drought and fire in Russia. Some noted in science meetings that the jet stream had taken on an unusual pattern, stretching down over the Eurasian continent and stagnating the weather patterns.

In a subsequent study (in press) using NASA satellite data, scientists William Lau and Kyu-Myong Kim of NASA's Goddard Space Flight Center found a connection between the wildfires and floods. The Russian heat wave and wildfires were associated with a largescale, stagnant weather pattern in the atmosphere—known as a blocking event—that prevented the normal movement of weather systems from west to east. Hot, dry air masses became trapped over large parts of Russia.

The blocking also created unusual downstream vortices and wind patterns. Clockwise atmospheric circulation near the surface brought cold, dry Siberian air into the subtropics, where it clashed with the warm, moist air being transported northward with the monsoon flow. The result was torrential rain in northern Pakistan.

Although the heat wave started before the floods, both events attained maximum strength at approximately the same time. Lau's team concluded that Pakistan's floods were triggered by the southward penetration of upper level disturbances from the atmospheric blocking, and amplified by heating and monsoon moisture from the Bay of Bengal. La Niña conditions made the tropics more receptive by providing abundant moisture.

NASA Report highlights the unusual weather patterns that cause extreme storm events giving rise to concerns about climate change and its global impact.

2011 Flood

The flood of 2011 occurred during the monsoon season in mid-August mainly in Sindh, surrounding areas of Balochistan and Punjab. The extraordinary rain event caused colossal damages to human settlements, infrastructure and agricultural lands.

In July 2011, precipitation remained below normal monsoon; however, from August 2011 to September 2011 the rainfall significantly exceeded the monsoon historic norms. A heavy rain occurred over the areas of Sindh across the Indian Territory and continued for three weeks in spells. This continuous rainfall over flat areas resulted in abnormal water depths and inundated a large area away from the Indus left bank stretching from Shaheed Benazirabad (Nawabshah) to coastal areas. An important damaging factor was the long duration of ponded un-drained water due to restricted drainage of the area. Runoff generated from continuous rain spells was ten times more than the drainage capacity of Left Bank Outfall Drain (LBOD) and Kotri drainage systems in Sindh that resulted in overflow of drains and flooding of area outside the drain system.

Maximum rainfall that occurred in second spell of monsoon was more than 600 mm. It affected the private and public properties of districts Mirpurkhas, Badin, Shaheed Benazirabad (Nawabshah), Sanghar, Tando Muhammad Khan, Umerkot, Tharparker, TandoAlla Yar and adjoining areas. Table 3 shows the summary of rainfall recorded in the months of August and September in different cities of Sindh Province.

City	Ra	Total (mm)	
City	August	September	Total (mm)
Mithi	530	760	1290
Mirpur Khas	231.1	603	834.1
Shaheed Benazirabad	353.2	268.4	621.6
Badin	331.2	628.4	959.6
Chor	276	268	544
Dadu	134.1	341.1	475.2
Padidan	251.2	172	423.2
Hyderabad	162.2	244.2	406.4
Karachi	61.2	212.2	273.4

Table 3: Rainfall Recorded in Sindh Province during 2011 Monsoon

"Annual Flood Report 2011" by FFC indicates that 23 districts in Sindh, 12 in Punjab and 1 in AJ&K covering about 6.8 million acres were affected by 2011 rains/floods across the country. This particular event claimed 516 human lives, damaged about 1.6 million houses and about 2.3 million acres of cropped area.

The major problems for slow delivery of drainage system were;

- i) In-efficient performance of natural drainage due to encroachments and obstructions,
- ii) Overtopping at number of places due to in-adequate capacity of drains,
- iii) Submergence of drains at out fall points,
- iv) Backflow in Mirpur Khas Main Drain,
- v) Limited capacity of the entire drainage network to cope with heavy storms,
- vi) Roads, canals, built up areas and drains caused compartmentalization of the area, and
- vii) In-adequate capacity of culverts/bridges at crossing points of drains.

Post flood management activities provided relief to the population through distributing necessary food items, health facilities and drinking water. However, no immediate steps towards the drainage of flood water were considered.

2012 Flood

Monsoon started across Pakistan in the third week of August 2012 which affected Khyber Pakhtunkhwa, Gilgit-Baltistan (GB) and Azad Jammu and Kashmir. The second spell of the monsoon started from the first week of September, over southern parts of the country. The torrential rains on 9th and 10th September hit the upper parts of Sindh (Districts Kashmore, Jacobabad & Shikarpur), Northeastern Balochistan (Districts Nasirabad, Jaffarabad, Killa Saifullah, Jhal Magsi and Loralai) and Southern Punjab (Districts Rajanpur & Dera Ghazi Khan). The unprecedented rains and flash floods flows of hill torrents emerging from Kirther and Koh-e-Suleman hill ranges led to flooding. The worst affected districts were Rajanpur, Dera Ghazi Khan (Punjab), Kashmore, Jacobabad, Shikarpur (Sindh), Nasirabad and Jaffarabad, Killa Saifullah, Jhal Magsi and Loralai (Balochistan).

During 2012 rains/floods, about 571 people lost their lives, 636,438 houses were damaged/ destroyed, 14,159 villages were affected and a total area of 4,746 km² was affected.

2013 Flood

The monsoon remained comparatively more active during the month of August 2013. Overall, five rain spells of heavy to very heavy intensity were experienced during the month of August. As a consequence of heavy rains in catchment areas, River Chenab attained very high stage at Marala, Khanki & Qadirabad barrages. Flood flow levels in other main rivers also increased. Indus River at Chashma, Kabul River at Nowshera and Jhelum River at Mangla (upstream) also attained high flood stage during that period.

The rains/floods during 2013 affected cropped area of about 1.107 million acres affecting 8,297 villages, claimed about 333 lives, fully damaged 33,763 houses and partially damaged 46,180 houses. Population of about 1.489 million was also affected.

2014 Flood

In September 2014, the monsoonal low across northern India and Pakistan produced extreme amounts of rainfall in 48 hours, causing deadly floods in both countries. The Kashmir region witnessed disastrous floods across majority of its districts caused by torrential rainfall. The Indian occupied Jammu and Kashmir, as well as Azad Kashmir, Gilgit-Baltistan and Punjab in Pakistan, were affected by these floods. By September 24, 2014, 367⁴people in Pakistan had died due to the floods.

The strongest post monsoon storm took place in Pakistan's recorded history when on 3rd of September a very low pressure system developed in parts of Jammu and Kashmir and north-east districts of Sialkot, Lahore, Kasur, Okara, Gujrat, Gujranwala, Jhelum. By the 4th of September, the rains became more widespread in the northern Punjab, Azad Kashmir and Khyber Pakhtunkhwa including the twin cities of Rawalpindi and Islamabad, Mangla, Rawalakot, Kotli and Jhelum. The heaviest amounts of rainfall however were recorded on 4th and 5th of September as several weather stations broke their 24 hour, 48 hour and total monthly rainfall records for the month of September.

The total amount of rainfall recorded between 3rd and 5th of September at various locations is as under:

- Rawalakot, Azad Kashmir 464mm
- Kotli, Azad Kashmir 410mm
- Lahore: Airport 498mm, Shahi Qila 466mm, Misri Shah 453mm, Shahdara Upper Mall – 389mm, Jail Road – 379mm
- Sialkot: Cantt 471mm, Airport 346mm
- Rawalpindi: Islamabad Airport 336mm, Shamsabad 311mm, Bokra 208mm
- Gujranwala: 286mm
- Kasur: 280mm
- Islamabad: (Zero Point) 274mm, Saidpur 268mm, Golra Sharif 209mm
- Okara: 257mm
- Gujrat: 231mm
- Murree: 204mm
- Jhelum: 202mm

Based on the lessons learnt from the previous floods, Flood Forecasting Division of PMD made better predictions this time. A comparison of forecasts and actual observed peaks on Jhelum and Chenab Rivers is presented in Figure 3.

⁴Source NDMA web retrieved on 21-10-2014 and Seminar on Flood event 2014

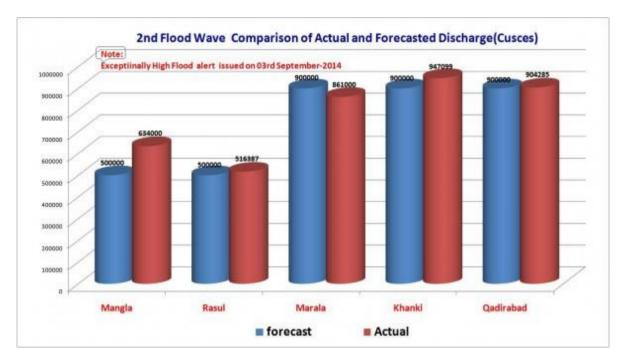


Figure 3: Forecast of Second Flood Peak by PMD (Source PMD)

A peak flood of 17,953 m³/s (634,000 ft³/s) at Mangla dam and 24,380 m³/s (861,000 ft³/s) at Marala barrage was recorded during September 2014 flood. Further downstream of Marala barrage, about 26,816m³/s (947,100 ft³/s) and 25,606m³/s (904,290 ft³/s) of flood peaks were observed at Khanki and Qadirabad barrages, respectively. Breaches were made in Athara Hazari dyke upstream of Trimmu barrage to save it. According to reports, the Trimmu Barrage works safely passed 650,000 cusecs of water resulting in the water levels to recede. More than 350 villages in Jhang District were flooded due to above mentioned breaches leaving trail of destruction behind. As the floodwater moved further south, water level started increasing at Panjnad and it flooded areas in Mithan Kot and 300 villages in Multan District.

According to an estimate⁵, 367 people died in the disaster. Over 2.5 million people were affected by the flooding in over 4,000 villages. Nearly 700,000 people were evacuated and 100,000 homes damaged. In Punjab, Azad Jammu & Kashmir and Gilgit-Baltistan, more than 2.4 million acres of crops were damaged and 9,000 cattle lost.

1.3.3 Historic Flood Damages

The floods of 1950, 1955, 1973, 1976, 1978, 1988, 1992, 1994, 1995, 2010, 2011, 2012, 2013 and 2014 were the events that caused tremendous damages to the economic growth. Heaviest direct flood damage to agricultural crops, followed by damage to urban and rural property and public utilities occurred. As per report of Federal Flood Commission, Islamabad (2014), more than 11,900 people lost their lives and the country suffered a cumulative financial loss of about US \$ 38 billion. About 192,500 villages were reportedly damaged/ destroyed and a total area of 603,000 km² was affected due to the past 22 major flood events. Table 4 provides details of financial and human life lost in these historical floods. Among the extreme flood events, 2010 flood was the most destructive one, which significantly added to the figures of losses. The damage caused by 2010 flood is estimated at US\$10 billion which is more than 50% of the cumulative damage of US\$ 19 billion in the 60 years period of 1950-2009.

⁵NDMA website accessed on 21-10-2014

Year	Direct Losses (US\$ million) 1US\$=86PKRs	Lost Lives (number)	Affected Villages (number)	Flooded Area (km²)
1950	488	2,190	10,000	17,920
1955	378	679	6,945	20,480
1956	319	160	11,609	74,406
1957	301	83	4,498	16,003
1959	234	88	3,902	10,424
1973	5,134	474	9,719	41,472
1975	684	126	8,628	34,931
1976	3,845	425	18,390	81,920
1977	338	848	2,185	4,657
1978	2,227	393	9,199	30,597
1981	299	82	2,071	4,191
1983	135	39	643	1,882
1984	75	42	251	1,093
1988	858	508	100	6,144
1992	3,010	1,008	13,208	38,758
1994	843	431	1,622	5,568
1995	376	591	6,852	16,686
2010	10,000 (@1US\$=86 PKR)	1,985	17,553	38,600ª
2011	3,730 (@1US\$=94 PKR)	516	38,700	27,581
2012	2,640 (@1US\$=95 PKR)	571	14,159	4,746
2013	2,000 (@1US\$=98 PKR)	333 8,297		4,483
2014	500 (@1US\$=100.9 PKR)	367 4065		9779
2015	170	238	4,634	2,877
Total	38,053	11,939	192,596	613,721

Source: (i) 2015-Annual Flood Report of Federal Flood Commission, Islamabad. ^a The figure quoted by FFC is 160,000 which is not supported by satellite data reported by NASA as 38,600.

This sort of trend is observed worldwide that construction of flood protection structures like bund, dykes etc., to provide protection against low floods (0-25 years return period) encourages economic activities in the protected areas and some permanent structures are built. In some cases, the waterway is curtailed to reclaim area for agriculture. These areas suffer maximum damages when high flood occur.

2 REVIEW OF EXISTING FLOOD MANAGEMENT PRACTICES

2.1 Review of Previous National Flood Protection Plans

After establishment of FFC, first National Flood Protection Plan (NFPP-I) was prepared with an investment schedule to be implemented during the decade 1978-88. Subsequently, two (2) NFPPs and other flood management documents were prepared for the specific time durations as given below:

- i. National Flood Protection Plan I for the period 1978 1988 as NFPP-I
- ii. National Flood Protection Plan II for the period of 1988 1998 as NFPP-II
- iii. National Flood Protection Plan III for the period of 1998 2008 as NFPP-III
- iv. First Flood Protection Sector Project as FPSP-I
- v. Second Flood Protection Sector Project as FPSP-II
- vi. 1988-Flood Damage Restoration Project
- vii. 1992-Flood Damage Restoration Project

Under National Flood Protection Plans I, II and III 1013 schemes were completed which was about 50% of the proposed schemes. Leftover works of NFPP-III are still in progress and are included as on-going projects in NFPP-IV. The summary of Federal Investment on flood protection works is given in Table 5.

							Cost Million Rupees
Sr.	Plan/Project	Period		posed emes ⁶	Executed Schemes ⁷		Remarks
No.	Fian/Fi0ject	Fenou	No.	Estimate d Cost	No.	Cost	Remarks
1	2	3	4	5	6	7	8
1	NFPP-I	1978-1988	840	9,500	311	1,730	100% by GoP
2	NFPP-II	1988-1998	735	8,500	180	1,419	100% by GoP
2A	FPSP-I	1989-1997	256	4,556	256	4,735	80% by ADB & 20% by GoP
2B	1988-FDRP	1988-1993	2,028	1,926	2,028	1,926	90% by IDA & ADB 10% by GoP
2C	1992-FDRP	1992-1998	1,980	6,659	1,980	6,659	80% by IDA, ADB, EU & KfW and 20% by GoP
3	NFPP-III	1998-2008	439	11,703	383	4,292	100% by GoP
ЗA	FPSP-II	1998-2007	391	13,877	101	4,165	80% by ADB & 20% by GoP
3B	Lai Nullah Floo Warning Syste	od Forecasting &	1	348	1	348	97% by Japanese Grant & 3% by GoP
4	Normal/ Emero Programme (2		1,151	44,407	271	4,012	100 % by GoP
	Total		7,821	101,476	5,511	29,286	
	NFPP-I, I	1, 111	2,014	29,703	874	7,441	

Note: Sr. No. 2C - also Include 1994 Rain/Flood Restoration Works Cost

EU : European UnionADB : Asian Development BankKfW : Kreditanstalt Fur WiederaufbauIDA : International Development AgencyGoP : Government of Pakistan

A review of investments in previous NFPPs as given in Table 5 indicates that PIDs and Federal Line Agencies proposed more than 2,000 flood protection schemes/projects with estimated cost of about Rs. 29,651 million, apart from the foreign funded/aided projects (FPSP-I & II and 1988 & 1992 FDRPs). However, only 874 flood protection schemes of the three Plan Periods (1978-2008) could be executed. During the three decades, foreign loans were secured for flood protection works/flood protection schemes. Since establishment of FFC in 1977, huge amount has been spent on flood sector projects, yet the flood events from 2010 to 2014 caused wide spread damages.

2.2 Review of Organizational Role and Responsibilities

2.2.1 Federal Flood Commission

Federal Flood Commission was established in 1977 to manage the issues of flood management on country-wide basis. It is a federal body headed by a Chairman working under ministry of Water and Power. The role and responsibility of FFC includes:

- i. Preparation of National Flood Protection Plans,
- ii. Approval of flood control schemes prepared by provincial governments and concerned federal agencies,

⁶NFPP-III, June 2001, FFC, Islamabad.

⁷Annual Flood Report, 2013 & 2014, FFC, Islamabad.

- iii. Review of flood damages to flood protection infrastructure and review of plans for restoration and reconstruction works,
- iv. Measures for improvements in Flood Forecasting and Warning System (FEWS),
- v. Standardization of designs and specifications for flood protection works,
- vi. Evaluation and monitoring relating to progress of implementation of National Flood Protection Plans,
- vii. Preparation of research program for flood control and protection, and
- viii. Recommendations regarding SOPs of reservoir for flood control.

2.2.2 National Disaster Management Authority (NDMA)

The National Disaster Management Authority (NDMA) was established under the Act – 2010 as a federal institution to deal with whole spectrum of disaster management and preparedness in the country.

The Authority charged with the following duties:

- i. Act as the implementing, coordinating and monitoring body for disaster management;
- ii. Prepare the National Plan to be approved by the National Commission;
- iii. Implement coordinate and monitor the implementation of the National policy;
- iv. Lay down guidelines for preparing disaster management plans by different Ministries or Departments and the Provincial Authorities;
- v. Provide necessary technical assistance to the Provincial Governments and the Provincial Authorities for preparing their disaster management plans in accordance with the guidelines laid down by the National Commission;
- vi. Coordinate response in the event of any threatening disaster situation or disaster;
- vii. Lay down guidelines for or give directions to the concerned Ministries or Provincial Governments and the Provincial Authorities regarding measures to be taken by them in response to any threatening disaster situation or disaster;
- viii. For any specific purpose or for general assistance requisition the services for any person and such person shall be a co-opted member and exercise such power as conferred upon him by the Authority in writing;
- ix. Promote general education and awareness in relation to disaster management; and
- x. Perform such other functions as the National Commission may require it to perform.

2.2.3 **Provincial Irrigation Departments**

At present, Irrigation Departments (PIDs) are the provincial entities headed by Secretaries under provincial Ministers of Irrigation. They are mainly responsible for operation and maintenance of the irrigation system.

PID's main functions include; river survey and hydrological data, operation and maintenance of barrages, operation and maintenance of canals, distribution of water, installation of tube wells, flood protection works, drainage schemes, land reclamation, construction of small dams, irrigation research, administration of canal and drainage works and assessment of water charges. The water charges are abysmally low at Rs. 135 per acre annually, a miniscule fraction of Rs. 60,000 per acre input annually, leaving PIDs cash strapped for maintenance of irrigations systems and flood protection works. Since floods in Pakistan follow a 10 year cycle of wet and dry spells, there is almost a memory lapse during dry spells with very little maintenance of flood protection works making them vulnerable when suddenly wet cycle begins PIDs is one of the major departments which play an active role in the management of floods. Its responsibilities are multi-dimensional.

2.2.4 Pakistan Meteorological Department

Pakistan Meteorological Department (PMD) is an attached department of the Cabinet Secretariat (Aviation Division). It is technical and service department and provides services mainly in the fields of meteorology, hydrology and seismology for the fulfillment of its objectives and national obligations. In addition to have various specialized units and centres (like Flood Forecasting Division, Drought Monitoring Centre, Research & Development Division etc.), PMD has a network of about 97 diversified observing stations and about 50 Automatic Weather Observing Stations (AWSs) which function under the technical and administrative control of PMD's various Directorates including Regional Directorates established at provincial capitals i.e. Lahore, Karachi, Peshawar, Quetta and GB, Flood responsible for Operational Forecasting Division (FFD) is Hvdroloav (flood monitoring/forecasting) in the country and issues all types of flood forecast and warnings across the country to different stakeholders, government functionaries and disaster management agencies.

2.2.5 Water and Power Development Authority

The Pakistan Water and Power Development Authority (WAPDA), was created in 1958 as a Semi-Autonomous Body for the purpose of coordinating and giving a unified direction to the development of schemes in Water and Power Sectors. The Charter of Duties⁸ of WAPDA is to investigate, plan and execute schemes for the following fields:

- i. Generation, Transmission and Distribution of Power.
- ii. Irrigation, Water Supply and Drainage.
- iii. Prevention of Water logging and Reclamation of Waterlogged and Saline Lands.
- iv. Flood Management.
- v. Inland Navigation.

WAPDA has lead role in providing hydrologic data from whole river network in Pakistan. Besides, WAPDA is responsible for installation and maintenance of staff gauges and telemetry network along various rivers. Real-time transmittal of data from telemetry system which is extremely important in flood warnings is responsibility of WAPDA. The operation of major reservoirs; Tarbela Dam and Mangla Dam, which plays significant role in mitigating floods, is the responsibility of WAPDA.

2.2.6 Pakistan Army

Pakistan Army invariably is called upon in aid of civil administration for undertaking relief and rescue operations for protection of life and property during flood season. Over the period, army has developed a comprehensive organizational setup to fight any challenges resulting from floods in the country. The setup is named as 'Army Flood Protection and Relief Organization'. General Headquarters Flood Relief Centre was established in 1977 and is functioning under General Staff Branch (Engineering Directorate) since then. Corps Flood Control Centers work under respective Corp Headquarters. Commanders Corps of Engineers at Lahore, Karachi, Peshawar and Quetta function as the Army liaison/ coordinating officers with the respective Provincial Governments.

Army takes an active part in flood rescue and relief operation. The equipment for flood relief operations are procured through Irrigation and Power Department according to the requirement of different formations. Explosive for the breaching sections is also provided by Irrigation and Power Departments/concerned department and further issued to formations and maintained by respective Army units on behalf of Provincial Governments.

⁸http://www.wapda.gov.pk/htmls/auth-index.html

2.2.7 Pakistan Commissioner for Indus Waters (PCIW)

For the purpose of cooperation in matters related to the Indus Water Treaty (IWT-1960), the Permanent Indus Commission was established, with a commissioner appointed by each country. In follow-up of IWT, an agreement was signed between India and Pakistan in 1989 through their respective PCIW, which includes provision to share rivers flow data as considered important for flood forecasting in Pakistan.

The Pakistan Commissioner for Indus Waters receives the Indian data normally once a day. The data is then passed on to the FFD, Lahore for preparation and issuance of flood forecast to concerned organizations. Frequency of data reception is increased to six hourly and even to hourly in case of severe flood situation. Pakistan Commissioner for Indus Waters is thus responsible to provide to the Chief Meteorologist, FFD, Lahore, the muchneeded data obtained from India for use in the flood forecasting models to ensure accurate forecasts for Rivers Sutlej, Ravi, Jhelum and Chenab. Pakistan Commissioner for Indus Waters is the only forum through which any clarification or further information can be obtained from India with regard to flood flows data or the flood control structures in India.

2.2.8 Provincial Relief Organization/Provincial Disaster Management/District Administration Authorities (District Disaster Management Authority)

Provincial Relief Organizations (now Provincial Disaster Management Authorities) are responsible for disaster preparedness, preparation of emergency response plan, rescue and relief measures and rehabilitation plan. Before seeking approval from Provincial Government for implementation, the PDMAs are to examine the vulnerability of different parts of the province to different disasters and specify prevention or mitigation measures. They should lay down guidelines for preparation of disaster management plans by the Provincial Department and District Authorities, evaluate preparedness at governmental & non-governmental, coordinate response in the event of disaster and give directions to District Disaster Management Authorities (DDMAs). They are also supposed to promote general education, awareness and community training. Relief functions at the District and Tehsil/Union Council level are now to be performed through DDMA.

Despite a significant role and wide range of responsibilities, the local authorities are hampered by lack of preparedness due to shortage of funds and accurate forecasts and early warning with the result that much of the relief is carried out by the Army.

2.3 Review of Existing Non-Structural and Structural Measures

2.3.1 Existing Non-structural Measures

Flood Forecasting and Early Warnings

Pakistan Meteorological Department has the key responsibility for flood forecasting and early warning. A special cell namely Flood Forecasting Division (FFD) collects hydro-meteorological data and after analyses dispatches necessary alerts and flood warnings to various stakeholders.

Flood Early Warning System of Pakistan (FEWS-Pakistan) was developed under 'Flood Protection Sector Project' with the beginning in 1990 and completion in 2007. It was developed by a joint venture of NESPAK and Deft Hydraulics (now Deltares) of The Netherlands. FEWS is based on mathematical model composed of two components; hydrological model (SACRAMENTO) and hydraulic model (SOBEK). Hydrological model is a rainfall-runoff model that computes flood hydrograph at the rim stations from the catchments of Jhelum, Chenab, Ravi and Sutlej Rivers in India and from hill torrents in Pakistan at the

specified locations on main rivers. Hydraulic model is a river geometry based mathematical model that simulates hydraulically the flood hydrographs given as an input from the hydrological models. The flood hydrographs are simulated from the rim stations to the Kotri barrage, the most downstream structure on Indus River and provides flood peaks and hydrographs at each of bridges and barrages or other built-in location. This information is used as an early warning to the downstream barrages/structures. FEWS is a useful tool for flood forecasting purpose.

Recently in parallel to FEWS, "Integrated Flood Analysis System" (IFAS) has been deployed at FFD. This project was initiated by UNESCO through funding from Government of Japan. IFAS is hydrological modeling software which is used to calculate the river discharge with the help of satellite rainfall data (GSMaP) provided by JAXA and/or ground rainfall data. It uses the Digital Elevation Model (DEM) and land cover/ use data in addition to precipitation data to calculate Run-off. The model covers flood forecasting along Indus River excluding Sutlej, Ravi, Chenab and Jhelum Rivers. Second phase of the project for extension of model boundaries to Indus tributaries has been initiated.

Japan International Cooperation Agency (JICA) under a follow-up cooperation worth Rs. 13 million has extended equipment to the Pakistan Meteorological Department (PMD), Islamabad for flood forecasting system of Lai Nullah. This follow up cooperation consists of providing equipment and technical assistance in continuation of previous assistance by JICA for mitigating the flood loss from Lai Nullah.

Tsunami monitoring and early warning is being carried out by PMD through National Tsunami Warning Centers (NTWC) having monitoring capabilities from east coast of Australia to the Atlantic Ocean. PMD has also developed link through special line with Japan and Hawaii warning centers. PMD has improved its capability of digital data processing and analysis and frequency domain within two to three minutes after the occurrence of any earthquake. The digital data recording and processing with international data has greatly improved the evaluation of source parameters.

Floodplain and Flood Risk Maps

Under FPSP-II, floodplain maps were prepared along Indus river and its major tributaries; Jhelum, Chenab, Ravi and Sutlej rivers using satellite imageries, SoP maps, Google maps and other field survey information. Flood inundation maps were developed by overlaying the inundation depth data obtained from SOBEK hydraulic model over the floodplain maps for the 5 and 50 year return periods. These maps indicate the extent of flood inundation with demarcation of low and high risk areas.

Floodplain Policies and Legislations

People living along the rivers consist of socially impoverished and vulnerable communities, who engage in agriculture and pastoral activities taking advantage of soil moisture available in river beds. The land is mostly government owned and by default people become owners of the land by occupation. They gradually build their permanent settlements and many times under political pressure, government itself also carries out development activities like building roads, schools, power network etc. In lower Indus below Guddu, where river bed is several km wide, large tracts of land are occupied by rich and powerful landlords who construct bunds often with government help. The restricted waterway is unable to sustain the force of flood waters causing breaches in flood protection bunds, as happened in Tori bund breach causing enormous inundation in Sind and Balochistan in 2010 floods. Similarly, many tributaries and nullahs draining into rivers are blocked completely, like Deg nullah which literally has disappeared causing widespread inundation. The urban drainage network has also suffered a similar fate causing urban flooding.

At present, there is no firm policy, river act or legislation to prevent the encroachments in the floodplains though urban areas have enough laws to prevent encroachment. While an effective policy is needed to prevent encroachments in the floodplains, the urban areas and their hinterlands need effective monitoring.

Under the present studies, the formulation of draft 'River Act' has been completed. The details on Draft River Act are provided in Task-C Report.

Hydro-meteorological Observation Network

Generally the hydrologic stations in Pakistan have been installed on the valleys of the main rivers and tributaries and the discharges of the rivers are measured at all the barrages. The observation networks are installed and maintained by the Water and Power Development Authority, the Provincial Irrigation Department and the Pakistan Meteorological Department. The data collected is used for flood forecasts and flood records. Surface Water Hydrology Project (SWHP) of WAPDA measures rainfall and river flow in the upper catchment of rivers. This data is transmitted to reservoir operating agencies and PMD through the High Frequency (HF) radio network of WAPDA. The Hydrology and Research Directorate of WAPDA operates gauges of rainfall and river stage under its telemetry system and, through its telecommunication system, provides data during flood season to PMD for flood forecasts. PID measures river flows at all barrages and rainfall at locations in areas below rim stations. PMD has a network for rainfall and other meteorological observations all over the country.

PMD, at present has weather radars at about seven (7) locations including radars at Mangla, Sialkot and Lahore that have been installed to provide aerial rainfall estimates of the various sub-basins of Jhelum, Chenab, Ravi and Sutlej rivers. Flood Forecasting Division of Pakistan Meteorological Department located at Jail Road, Lahore receives and analyses all the hydro-meteorological data/information and issues flood forecasts.

The current hydro-meteorological network for flood forecasting and communication systems comprises:

- a) High Frequency (HF) radio based network,
- b) VHF real-time telemetry system,
- c) Meteor-burst telemetry system, and
- d) Weather Radars at Sialkot, Lahore and Mangla.

These systems are briefly described below;

High Frequency Radio Based Network system is operated by WRMD of WAPDA and PID, and transmits the stage and flow data at the barrages and a few other key-stations at every 6 hour. Under FPSP-I, 69 HF radios were provided to WAPDA, PID, PMD and civil administration. To upgrade and strengthen the network, 21 more HF radios were provided under FPSP-II.

VHF Real-Time Telemetry System is operated by HRD of WAPDA for transmitting rainfall and river stage information gauged at a number of key-stations. There are 24 telemetry stations and among these 7 are located in Indus river basin, 8 in Jhelum river basin, 5 in Chenab river basin, 3 in Ravi river basin and 1 in Sutlej river basin. The VHF real-time system has not been functioning properly since its installation in 1981. Under FPSP-I the system was rehabilitated temporarily in 1995. However, the system worked partially but without reliability. Its usefulness during the last three floods has been much below expectation. Meteor-burst Based Communication System (MBCS) was installed as replacement of VHF telemetry system under FPSP-I. This system, consisting of 24 gauging stations was completed by March 1998. The system consists of; 24 Remote Terminal Units (RTUs), HRD Maintenance Centre Lahore for monitoring of sensors for correct operation, 1 Master station at Baddoki (near Lahore) for receiving data from above RTUs and HRD Monitoring Centre in FFD premises to receive data from master stations. The system transmits hourly rainfall and river levels data using MBCS. It uses trails of meteors in the troposphere for reflecting radio wave signals to establish data communication. Data is delivered to FFD for making flood forecasts. Under FPSP-II, 20 more new gauging stations have been installed across Indus basin.

Community Role

Communities living in/along riverine areas are unwilling to pay heed to flood warnings as they lack resources to quickly move their assets out of floodways resulting in heavy loss of life and property. Images of people trapped in floodwaters and being rescued by army boats and helicopters is a familiar site on television screens. Floodproofing, such as concrete foundations and plinth levels above HFL of 100 years Return Period-a measure practiced in developed countries, cannot be practiced for lack of resources. Similarly, flood insurance also cannot be implemented due to inability of the people to buy insurance policies. Flood zoning coupled with subsidies to buy insurance policies for people adhering to zoning policies can perhaps encourage people to heed flood warnings in time, thus reducing flood damages. An awareness campaign and community mobilization through NGOs can reduce flood damages

Reservoir Operation Policies

Presently, Tarbela dam is operated for flood situations according to its O&M Manual while Standard Operating Procedures (SOPs) have been developed for Mangla Dam. More description is presented in Section 4.3.3 of this report.

2.3.2 Existing Structural Measures

Dams and Reservoirs

The role of reservoirs in flood management is very important and historic flood events (2010 & 2014) have highlighted their significance. Pakistan's western rivers have two major reservoirs Tarbela and Mangla on Indus and Jhelum Rivers, respectively. There is no major reservoir on Chenab River which can significantly play a role in flood peak attenuation. Chiniot dam has been identified with 1.29 MAF gross capacity. Thein dam and Bhakra dam along Ravi and Sutlej Rivers in Indian part of catchment are already playing effective role in dampening of flood peak magnitudes in these rivers. The location of existing major reservoirs is shown in Figure 4.

Consultant's analysis indicate that construction of Mangla Dam has reduced the intensity of large floods (about 100 year recurrence interval) by about 20%. The flood peak of 2014 flood released from Mangla could have been reduced by about 40% if the reservoir had been filled up to EI.1242 ft, instead of EI. 1241 ft.

Similarly India's Thein and Bhakra dams on Ravi and Sutlej rivers significantly lowers the magnitude of frequent (low and medium) floods and are able to shave the peaks of large floods (about 100 year interval) by about 20%.

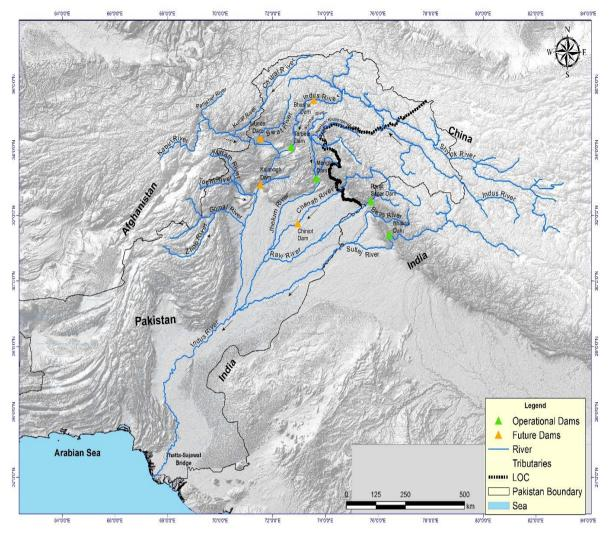


Figure 4: Existing and Future Dams

Embankments/Bunds, Spurs and Studs

The existing flood protection facilities like embankment/bunds and spurs in the four Provinces of Pakistan and AJ&K are given in Table 6.

Province	Embankments (km)	Spurs (No.)
Punjab	3,334	496
Sindh	2,424	46
Khyber Pakhtunkhwa	352	186
Balochistan	697	682
Azad Jammu & Kashmir	13	-
Total	6,820	1,410

Source: 2014-Annual Flood Report of Federal Flood Commission, Islamabad.

In order to safeguard the areas from inundation, about 6,807 km of embankments have been constructed along major rivers and its tributaries. The bund system has gradually improved with the development of barrage controlled irrigation and has expanded to protect irrigated agriculture and population. In Punjab, the bunds contain meandering rivers within limits and in case of high floods, the right bank is breached to allow flood waters to return to the river due to south easterly slope of the land. In contrast, in Sindh, rivers flow on a ridge

and if the bunds are breached the water does not return to the river. Therefore, to contain water within bunds, first, second and at places third line of bunds have been built.

Out of a total of 6,807 km length of existing bunds, Sindh has 1,525 km as first line and 899 km as second line of bunds. At places loop bunds have been provided. Punjab has about 2,947 km as first line bunds and 387 km as second line bunds. In Khyber Pakhtunkhwa, 352 km length of embankments have been constructed along major river system, while in Balochistan 697 km long bunds have been constructed to safeguard areas from the onslaught of hill torrents.

The spurs along the rivers of Pakistan have been constructed to encounter the problem of land erosion, which is caused due to changes in river morphology. During the last few decades, about 283,500 ha of land have been lost due to erosion. In order to protect the areas from erosion, 242 spurs were constructed prior to the start of Flood Protection Sector Project in 1987. Of these, about 120 were for the channelization of flows to the barrages and bridges and 122 for flood management in the areas. Another 1,168 new spurs have been constructed after 1987. The aggregate number of spurs in the country has accordingly increased to 1,410.

Gabions Protection/Retaining Walls

In hilly areas the rivers usually have high gradient/velocity flows. In 2011, Swat river caused heavy damage retaining walls, bridges, spurs and other structures. Stone protection alone against bank erosion is not sufficient. For such locations, the most stable structural measure is the provision of stone retaining wall (with or without gabions). Gabions are well suited for retaining walls because of their flexibility and also to make full use of readily available local stone. These retaining walls are mostly used in hill torrents areas like Balochistan, Khyber Pakhtunkhwa, AJ&K and Gilgit-Baltistan.

In addition to the above, under the Task-B Report of present project studies, a comprehensive inventory of the existing flood protection structures/works in all the regions of Pakistan has been prepared. During studies, various Federal & Provincial Authorities and Organizations have been approached for the collection of details of existing flood protection works up to 2014 and under FPSP I & II. Some available information was obtained from the documents i.e. Flood Fighting & Contingency Plans, Completion Reports, etc., and the remaining information has been collected through field visits and official meetings. The inventory includes information relevant to these structures/works, their location, type, year of completion, cost of completion and their present physical status whether intact, damaged or washed away. The detailed number of flood protection facilities existing in the Provinces and FLAs are given in Task-B Report and the summary of these facilities are given in Table 7.

Province / Federal Line Agency / Department	Embankment / Bund / Flood Protection Wall	Spur / Stud / Flood Dispersion Structure	Watershed Management Interventions
Punjab	394	791	-
Sindh	257	4	-
Khyber Pakhtunkhwa	560	224	-
Balochistan	257	3	-
FATA	205	4	-
Gilgit-Baltistan	28	2	-
AJ&K	0	13	-
Pakistan Railways	7	1	-
Sub-Total	1,708	1,042	-
NGOs	192	8	7
TOTAL	1,900	1,050	7

 Table 7: Existing Flood Protection Structures

Source: Task-B Report, Development of Inventory of Flood Works and Benefit Monitoring & Evaluation of Flood Protection Works

2.4 Shortcomings, Constraints and Gaps in Existing Flood Management Practices

2.4.1 Shortcomings in Policy and Planning

There has been absence of a coherent water policy to deal with water issues in the country. Finally, after much debate and discussions at various forums, the government seems to be moving towards formulating a water policy for which a draft water policy is in circulation. The draft national water policy recognizes the need for appropriate flood management, emphasizing structural and non- structural measures. However beyond a policy until now, lack of national will to address the issue and enforce its implementation has been a stumbling block in formulating an Integrated Flood Management Plan. Structural measures are easy to implement, are visible and show early results. Non-structural measures on the other hand require behavioral change on part of all stakeholders, are not attractive or resource intensive and given the psyche of the nation, are very difficult to implement. Encroachment of floodplains, sewage dumping in city drains, blockage of drainage paths require determined policy and implementation.

NFPP-IV seeks to address this issue through formulation of River Act, which is submitted as part of the Plan. It needs to be approved and implemented without any political, bureaucratic or other considerations.

2.4.2 Shortcomings in Design Flood Limits and Design Criteria

During the 2010 flood, the peaks in the Swat river at Munda Headworks, Kabul river at Nowshera, and Indus river at Taunsa barrage were much higher than the historical peaks, with 100-year return periods. Yet the flood management approach currently in use has no provisions for floods exceeding design limits. Due to changes in the patterns of flooding and in the behavior of streams, the design limits and criteria for major river structures, as well as structures in rural and urban areas, should be reviewed.

2.4.3 Limitations in Barrage/Bridge Capacities

Some barrages and bridges have low flood passing capacities. For this reason, these structures create constrictions, which cause affluxes upstream, that damage flood protection works and river-training works. Given that a barrage can only be designed for floods of a certain return period, the importance of breaching sections must be emphasized, and alternative solutions must be found for these locations.

2.4.4 Constraints in Flood Early Warning System

While Pakistan's flood forecasting and early warning system (FEWS) has demonstrated its usefulness, it has not been fully utilized. Under the present Consultancy services, FEWS has been upgraded to include hydrological models of Swat River and Kabul River basins. As FEWS requires inflow hydrograph at rim stations which are; Tarbela, Mangla and Marala, PMD has advocated to extend the system's coverage to the upper reaches of Indus and Chenab rivers with particular emphasis on improving rainfall forecasts.

FEWS can only be utilized with full benefits if meteorological forecast during monsoon season can be made qualitatively as well as quantitatively well in time. This would give an adequate lead time to predict floods and their magnitude.

2.4.5 Financial Limitations and Constraints

The repair and rehabilitation of flood protection works, especially during pro-longed dry cycle, suffers from a memory lapse that floods do occur. Meagre financial resources available and further miniscule allocation in the budget, makes it virtually impossible to keep the health of the protection works intact. The financial limitations also affect the level of investment which directly determines the degree of protection against floods. Normally, flood protection bunds are designed for 25 year return period which is quite low. Higher return period floods of 50, 100 or 1000 years require higher investments.

An untapped source of funding are the water charges which charged for irrigation at Rs.135 per acre are abysmally low. Enhancement to Rs. 1,500 per acre, as recommended by FoDP, will raise Rs. 33 billion for Punjab alone. It is high time that operation and maintenance of irrigation and flood infrastructure is financed through enhanced water charges rather than foreign funding.

2.4.6 Gaps and Lapses

A thorough review of planning and associated actions has been carried out to identify major gaps and lapses in flood protection measures. These gaps have been categorized as institutional, managerial, technical and of financial nature and are described below;

Institutional Gaps

- i. Lack of coordination between federal and provincial departments during floods
- ii. Lack of technical data sharing mechanism among departments
- iii. Lack of expertise and specialists in flood handling departments
- iv. Lack of definition of roles and responsibility in departments towards floodplain encroachments

Managerial Gaps

- i. Lack of regular inspection/monitoring of flood protection structures
- ii. Lack of technical expertise in operation of water control structures
- iii. Lack of information and real-time instructions at water control structures

Technical Gaps

- i. Limited real-time data availability
- ii. Low density of hydro-meteorological gauges as compared to International standards
- iii. Limited information on spatial and temporal forecast of Monsoon events
- iv. Limited reaction time for flashy streams
- v. Non-uniform design standards for embankments and barrages
- vi. Lack of storages for flood peak attenuation
- vii. Poor maintenance, monitoring and repair of flood embankments

Financial Gaps

- i. Lack of funds for implementation of flood protection schemes highlighted in NFPPs
- ii. Lack of capacity to consume allocated funds
- iii. Limited funding by GoP which results in Securing Loans to address requirements

3 PLANNING STRATEGY, OBJECTIVES AND GOALS OF NFPP-IV

3.1 National Water Policy

Water has competing demands for consumptive and non-consumptive use of water as it is used for drinking and sanitation, irrigation, hydropower, industry, environment, river system, wetlands, aquatic life, forestry, recreation and sports, and navigation. Draft National Water

Policy recognizes the need of an integrated water management strategy that aims at maximizing the sustainable economic, social and environmental returns. The Draft National Water Policy reflects this in the following manner:

- Construction of flood protection facilities and maintenance of existing facilities
- Review of design and maintenance standards of existing facilities
- Establishment and promotion of flood zoning and enforcement of appropriate land use
- Optimized reservoir operating rules
- Improved and updated flood manuals
- Effective use of nonstructural measures
- Creation of flood response plans

The policy needs to be adopted without further delay and mechanism set in place for its early implementation.

3.2 Planning Objective and Goals

The formulation of a comprehensive integrated and innovative National Flood Protection Plan is the main objective of the present studies. The Plan should propose effective short term, medium term and long term measures for next ten years which should include; rehabilitation of flood protection works, construction of new works, up-gradation and strengthening of meteorological and flood forecasting system, updating of floodplain mapping and zoning, formulation of River Act, flood and disaster relief and others. The objectives of the Flood Protection Plan-IV are quite clear that effective measures should be proposed for providing long term protection to the communities living in mountainous, riverine, coastal and urban areas. By implementing National Flood Protection Plan-IV, it is expected that the main goal of saving the population from flood hazards throughout Pakistan would be achieved.

3.3 Planning Strategy

The planning strategy for development of National Flood Protection Plan-IV, in line with the current practices worldwide, is focused on integrated flood management planning laying more emphasis on the non-structural measures, like reservoir operations, flood forecasting and early warning, flood risk zoning, watershed management, flood proofing and insurance, disaster management and other measures aimed at mitigating flood damages rather than completely controlling floods- an impossible task as experienced worldwide. However, considering the uniqueness of Indus Basin with its large integrated network of dams, barrages and canals, which is the lifeline of agriculture economy of the country, the protection of this infrastructure as wells as the irrigated area that it feeds and which has been the focus of previous three Flood Protection Plans; the maintenance, up-gradation and in some cases new construction especially in light of 2010 floods, has not been ignored. In order to address these two issues, the need for an Integrated Flood Management Plan cannot be over emphasized.

Following the super flood of 2010, the Government of Pakistan planned to have a comprehensive flood management plan for the next 10 years. In the past, emphasis had been on the structural measures alone. Non-structural measures are now being fully incorporated. Investments on non-structural measures are minimal on a short term basis and are extremely important in the long term to make structural measures more effective and purposeful. Moreover, there are no environmental impacts associated with non-structural measures.

Encroachments on floodplains for agricultural purposes, associated settlements and other infrastructure are main reasons for increasing flood damages. Judicial Flood Enquiry Report following the flood of 2010 also highlighted the need to setup and effectively manage the floodplains. Well informed community role is also required so that permanent settlements in the floodplain areas are avoided.

Deforestation in the uplands of rivers at an alarming rate needs to be addressed immediately. This is one of the causes of global warming/climate change, silt erosion and landslides. Another cause of global warming/climate change is the excessive release of carbon dioxide from the factories, vehicles etc., due to non-implementation of laws and regulations. Improper disposal of solid waste in the towns and cities is one of the main causes that result in outburst of diseases immediately after the floods. Thus, formulation of a comprehensive program for watershed management and environmental management is the need of time.

The planning strategy has thus following three elements:

- Reducing the flood peaks and inundation extents
- Reducing susceptibility to damage
- Mitigating the flood impacts

These elements are reflected in the Integrated Flood management Plan as discussed below.

4 INTEGRATED FLOOD MANAGEMENT

4.1 General

Floods are part of a natural cycle that can never be fully controlled. "Flood Control" is therefore an allusion raising false expectations. An integrated approach towards flood management to save lives and to reduce flood damages is the accepted best practice world over. The benefits of floods also cannot be ignored. Rich in nutrient, flood waters recharge groundwater, restore polluted waters in lakes and ponds, regenerate riverine forests and enrich the soil. It has been documented that subsequent to floods, crop yields register a significant increase. In ancient and pre-modern times, man living in flood plains built settlements on high ground thereby avoiding flood damage while benefiting from flood waters. Increased demographic pressures and economic activity forced man to move to flood plains resulting in increased flood damages. Compounding the problem in Pakistan is the vast network of barrages and canals the protection of which necessitate confining floodwaters within embankments to not only safely dump high beneficial flood waters into the sea but also endangering downstream structures which now must cope with higher discharges because of confinement in upper reaches.

In Pakistan, flood fighting is more of a reaction than pre-emption. Flood management in various parts of Pakistan is fairly a complex issue, due to the varying physiographic, climatic, demographic and socio-economic conditions. These can be best addressed with an integrated flood management approach.

4.2 Components of Integrated Flood Management

Integrated flood management has two distinct components i.e. structural measures and nonstructural measures. Integrated flood management is a fusion of different strategies. Structural and non-structural measures help in accomplishing different strategies involved in integrated flood management as shown in Table 8. Construction of dams, dikes levees etc., reduce the flooding and flood forecasting and warning can reduce the extent of damage caused by floods. An effective integrated flood management plan involves amalgamation and coordination between different strategies and departments responsible for respective tasks. Both the components of integrated flood management are included in NFPP-IV and are discussed in the subsequent sections.

Strategy	Options Category					
	Watershed management	Non-structural Measure				
	Dams and reservoirs	Structural & Non-structural Measure				
Reducing Flood	High flow diversions	Structural & Non-structural Measure				
	Channel improvement	Structural & Non-structural Measure				
	Flood Forecasting and Early Warning	Non-structural Measure				
Reducing Susceptibility to	Strengthening of existing rain and river gauging network	Non-structural Measure				
Damage	Floodplain regulation	Non-structural Measure				
Damago	Construction of flood protection and river training works i.e. levees, dikes, spurs etc.,	Structural Measure				
	Information and education	Non-structural Measure				
Mitigating the	Disaster preparedness	Non-structural Measure				
Flood Impacts	Post- flood recovery	Non-structural Measure				
	Flood insurance	Non-structural Measure				

4.3 Non-structural Measures and Future Challenges

There are numerous non-structural measures that need to be addressed on priority basis. These are the future challenges for integrated flood management in Pakistan has to meet on the long and short term basis for the sake of reducing human sufferings. These are briefly discussed here under this section.

4.3.1 Watershed Management

Proper management of the watersheds has become a serious concern over the years. Changes in the upland watersheds have resulted from a range of human activities. These factors include changes in farming systems, over-abstraction of water, over-grazing, deforestation and pollution. Extra magnitude of deforestation has caused production of flashy floods increasing threat to the human life, valuable property and infrastructure. In addition, this over-grazing and deforestation has increased soil erosion and reduced the life of reservoirs. Watershed management aimed at increasing vegetative cover which increases groundwater recharge, reduces runoff while at the same time providing extra fodder to grazing animals is a low cost but long term measure that is dependent on changes in human behavior prompted by community education and awareness and also through regulatory framework.

The 1991 Forest Policy recommended watershed planning and coordination as a federal function with the responsibility of implementation continued to be with provinces. Then in 2001, the participatory approach of forest management was included in the national policy. There is a need for a permanent think tank inside and outside the government and advocacy groups to support forest policy formulation and implementation process on a perpetual basis as reflected in the Forest Policy 2001. However, there are well known impediments in implementation of any sort of policy.

Under present studies, seven (7) watershed regions have been identified in Pakistan. In these regions following areas are proposed for development of watershed management under NFPP-IV:

Region

- i. The Northern Mountain Region
- ii. The uplands of Northern Punjab
- iii. Western Mountain Region
- iv. The South-Western Balochistan Plateau
- v. The Coastal Zone
- vi. The Indus plains
- vii Gilgit-Baltistan

Proposed Watershed Area

Swat Basin Hazara Area, Haro & Soan River Gomal, Zhob, Kaha and various hill torrents Nari Basin Hub Basin Gaj Nai Basin Chilas

To achieve the above mentioned objectives for development of watershed management, the first step is to identify the appropriate areas within above mentioned regions/river basins for watershed management and selection of suitable watershed management measures for that area. Following actions need to be taken:

- i. Establish Watershed Management Departments or strengthen existing forestry departments with the relevant Provincial Governments,
- ii. Formulate watershed management policy, guidelines or plan for each of rivers according to their requirement,
- iii. Carry out necessary legislation at national level as well as provincial level and implement forcefully,
- iv. Allocate/arrange necessary funding, and
- v. Effective enforcement of the existing laws and regulations on forests use and management and involvement of the communities in the policy making process from the very outset enables the government to address sharp forest decline by creating a feeling of sense of ownership and empowerment among communities.

4.3.2 Global Warming

In its most commonly used sense, "Global Warming" refers to the gradual warming of globalaverage temperatures due to the slowly increasing concentrations of man-made atmospheric greenhouse gases, primarily carbon dioxide. But global warming can alternatively refer to simply the observation of warming, without implying the cause(s) of that warming. The most popular explanation for global warming is the burning of fossil fuels, mainly petroleum and coal, which produces carbon dioxide as one of the by-products. The net effect of greenhouse gases is to keep the lower layers of the atmosphere warmer that they otherwise would be without those gases.

Deforestation is another reason of increase in global warming. The trees when alive absorb carbon dioxide and release oxygen during day time and absorb oxygen and release carbon dioxide during night time. Till the time of a living tree, nature balances all the releases and absorption. However, when a tree is cut down, it only releases carbon dioxide. The whole ecosystem is disturbed due to this human intervention. Few recommendations to minimize release of greenhouse gases and reduce the likely warming of upper atmosphere are:

- i. Control the release of carbon dioxide by vehicles through strict implementation of laws and imposing penalties to prevent such vehicles to be on road that produce excessive smoke especially diesel consuming vehicles like buses, trucks etc.;
- ii. Raise the standard of population living below the line of poverty by providing them electricity and natural gas to avoid burning of wood for cooking of their meals and heating of their livings to fight against cold weather;
- iii. Prevent excessive grazing, deforestation and cutting of trees; and
- iv. Forestation, soil conservation and improvement in land use in the watersheds should be promoted.

4.3.3 Role of Mangla and Tarbela Reservoirs in Flood Mitigation

There are two major reservoirs in the Indus river basin in Pakistan; Mangla dam on Jhelum River near Mangla and Tarbela dam on Indus River near Tarbela. Both of these were constructed during 1960s and 1970s, respectively for power generation and irrigation with the priority to store/release water for irrigation purposes. At time of construction, both of these dams were not meant to mitigate floods. Flood mitigation was only possible if the storage was already below the maximum conservation. The flood surcharge storage was provided over and above the maximum conservation levels of both the dams to pass the design flood with the operation policy to keep the reservoir level at maximum conservation level by passing outflow equal to inflow till the time inflow exceeds the design outflow capacity and the excessive flood volume to be stored in the flood storage designed for the purpose.

However, due to unprecedented damages which occurred during the flood of 1992, it was felt to change the operational policy to mitigate the floods to some extent by lowering the reservoir levels below the maximum conservation levels immediately after receiving flood forecast of a high magnitude flood. Thus, the Standard Operating Procedures (SOP) for Tarbela and Mangla reservoirs were set by the competent operating authorities. However, the SOPs for Mangla reservoir were revised by consultants, NESPAK, with the competent operating authorities on board keeping in view the floods of 1992 and 2010. Mangla reservoir was successfully operated by Mangla Dam Organization (MDO) during the flood of 2014 with some reservations on it. A small description on how Mangla reservoir was operated during 2014 flood is presented in the paragraphs below.

In the normal conditions releases from reservoir are made as per IRSA indent. In flood situation, when reservoir level is at or above El. 1238 ft., it is operated by as per instructions issued by local flood management committee at Mangla.

Heavy rainfall was reported on September 4, and a forecast of 200,000 cusecs to 600,000 cusecs was issued at 10am by PMD. On the day, the reservoir level was raised at/above El. 1229 ft. and IRSA reduced the indent from 30,000 cusecs to 15,000 cusecs. On September 5, two (2) forecasts were issued. The 1st forecast was made at 1030 hours with the prediction that well marked low pressure was weakened and likely inflow would be 300,000 cusecs to 500, 000 cusecs. The reservoir level was El. 1236 ft in the morning which was raised to El.1238 ft. at 1300 hours with inflows to Mangla reservoir as 634,000 cusecs. The 2nd forecast was made on the same day at 1400 hours with prediction that probable inflow would be more than 700, 000 cusecs. Immediately afterwards, the SOP for Cat-III Flood were Implemented. The outflows increased gradually from 266,185 cusecs at 1500 hours to 499,624 cusecs at 2100 hours to mitigate the affect of expected peak inflows above 700,000 cusecs. The SOP states that increase outflow to 475,000 cusecs after achieving El. 1240 ft and keep watching till elevation rises to El.1241 ft. The reservoir level reached at El. 1241 ft. at 1600 hours. The SOP states to increase outflow to 500,000 cusecs. During the period of

operation, river gauge data and rainfall data was analyzed on hourly basis. When recession in the flood flows was observed, the outflows were reduced to 200,000 cusecs on September 6 at 0600 hours to give relief to downstream areas. According to WAPDA, the operation helped to avoid synchronization of flood peaks of Mangla and Marala at Trimmu which remained less than 650,000 cusecs as per SOP. Figure 5 presented below shows the actual recorded hourly inflow, outflow and reservoir level data.

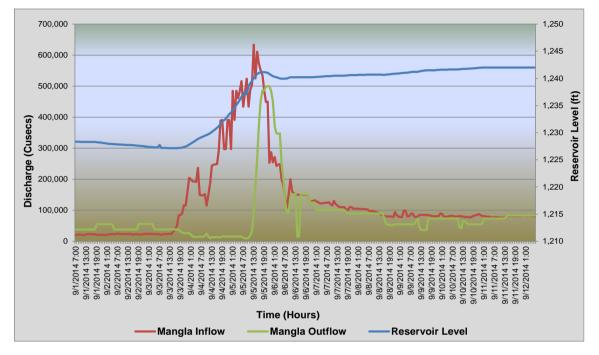


Figure 5: Hourly Inflows, Outflows and Reservoir Levels at Mangla During 2014 flood

A review of Mangla reservoir operation reveals that mostly it was according to the SOPs. Without a better meteorological forecast where inflow and volume of flood can be predicted, it was difficult to operate the reservoir better than this because during such rains and floods the ultimate filling of reservoir up to level El. 1242 ft. is the responsibility of MDO. However, the only question arises, why the reservoir level was not allowed to be raised at or above El. 1242 ft when there was storage available between El. 1241 ft. and El. 1242 ft. Further there was flood storage available above El. 1242 ft. Perhaps flood could have been mitigated little more in case reservoir level was allowed to be raised up to or above El.1242 ft. This indicates that there were a little flows in implementing the SOPs.

The following are recommendations for making reservoir role in flood mitigation more effective:

- i. There is strong need to review and improve the existing SOPs for Tarbela reservoir so that some more relief can be provided to the downstream areas.
- ii. There are numerous large to small reservoirs planned and proposed on rivers and streams. The storages which are proposed in WAPDA's priority list shall be implemented with consensus of all provinces. These storages would have a wider range of impact in the floodplains of rivers depending upon the flood mitigation storage of these reservoirs.

4.3.4 Floodplain Mapping and Zoning

Under present studies, floodplain maps for the Indus river and its major tributaries; Jhelum, Chenab, Ravi and Sutlej rivers have been up-dated and new maps for Swat and Kabul rivers have been prepared using satellite imageries, SoP maps, field survey information etc.

Further, district level flood inundation maps for above mentioned floodplains have been developed for the floods of 5, 15 and 50 year return periods with demarcation of high, medium and low flood risk areas. An example of district level flood risk map is shown in Figure 6.

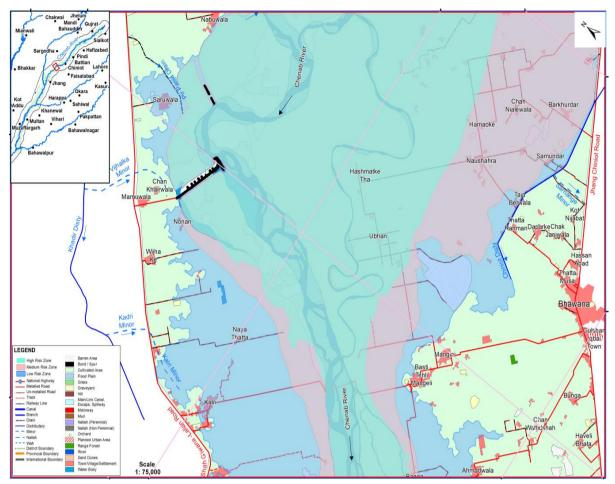


Figure 6: High, Medium and Low Flood Risk Area Map on District Level

4.3.5 Floodplain Regulations

This particular aspect has been neglected in past. A large amount of cultivable lands exists along floodplains of major rivers across Pakistan. The people built their permanent structures in the floodplains. Due to political influences, the governments are forced to construct roads, bridges and other infrastructure, consequently causing huge damages to lives and property. Existing information on floodplains and its usage is essential in formulating policy and implementing regulations to handle floods.

Under this project, a comprehensive effort has been made to formulate draft 'River Act' to control existing and future land use through floodplain regulations. There is strong need to legislate and implement the regulations in the floodplains to avoid all sort of losses.

4.3.6 Flood Forecasting and Warning

An effective and timely flood forecast and warning is a basic need to handle emergencies and to prevent flood disasters ahead of time. Better, longer and accurate the forecast the better would be the reaction of agencies/community/stakeholders.

Flood Forecasting Division (FFD) of PMD issues precipitation and flood forecasts based on

examining weather charts, satellite mapped precipitation, statistical flood forecasting tool. FFC got developed a phenomenon based Flood Early Warning System for FFD of PMD to have more reliable flood forecasts in the Indus system of rivers. The existing FEWS has been updated in the current study by including Kabul river from Warsak to Nowshera and the whole Swat river basin i.e. till confluence with Kabul.

With the above update, FEWS covers upper watersheds of Swat, Jhelum, Chenab, Ravi & Sutlej and the hill torrents, and provides simulated flood hydrographs at the rim stations by using the forecasted or real-time rainfall.

In addition, the river reaches of Indus and its tributaries below rim stations along with Kabul below Warsak are also covered in the FEWS to get the forecasted flood hydrograph at various barrages and bridges across the Indus and its tributaries (JCRS).

Flood forecasts at rim stations can be made by using:

- (i) Forecasted rainfall (best choice but with low reliability) lead time = time duration between issuance of forecast and occurrence of event + lag time
- (ii) Real-time or near real-time rainfall estimates (good choice with relatively better reliability) lead time = lag time

Given the importance of forecasted rainfall to get a reasonable reaction time at the rim stations e.g. Marala on Chenab, Mangla on Jhelum, the current level of knowledge to generate at least 24 hours Quantitative Precipitation Forecast (QPF) with (at least) 3 hour time distribution, requires improvement. Similarly real-time or near real-time rainfall estimation also requires improvements by strengthening of existing rain measuring and river gauging network.

In the current NFPP-IV, specific cost provision has been made to undertake a study to improve the QPF and FEWS-Pakistan model. This study would include, inter alia;

- a) For improving forecasted rainfall:
 - i) Confirm utility of satellite data for rainfall estimation and forecasting
 - ii) Optimum use of satellite data for rainfall estimation and forecasting
 - iii) Survey of available weather models and their utility for the Indus catchments
 - iv) Verify the validity of analyses and forecasts of the selected models
- b) For improving real or near real-time rainfall estimation:
 - i) Analysis of existing Radars data from Sialkot, Mangle and Lahore to determine storm motion and orographic effects
 - ii) Determination of the meteorological situations and types of rain events which give rise to systematic overestimates or underestimates of rainfall by Radar
 - iii) Study of Radar observed storm characteristics and of influence of orography under different meteorological situations
 - iv) Determination of the relationship between river levels and Radar rain estimates for the hill torrents and their catchments
 - v) Study of spatial and temporal variability of rainfall to determine the ability of gauge measurements to represent aerial rainfall over a range of time periods and areas
- c) For improving FEWS-Pakistan model:
 - i) Include catchment area of Indus river upstream of Tarbela dam
 - ii) Update rivers geometry for low flood forecasts
 - iii) Remove bottle necks of FEWS model keeping in view reservations of PMD
 - iv) Train professionals of PMD

The data environment and modeling techniques for flood forecasting have been improved with passage of time, still various steps are needed to improve and extend flood forecasting system.

4.3.7 Strengthening of Rain and River Gauging Network

A dense hydro-meteorological network is strength of a country to observe and disseminate data for early warning and flood forecasting. Existing density of gauging stations need to be augmented as per World Meteorological Organization (WMO) standards and minimum requirements.

The requirement to install new gauging stations has been ascertained under current studies by following the World Meteorological Organization guidelines with respect to WMO's predefined physiographic classification. Table 9 indicates area in square kilometer for a single gauge for precipitation, evaporation, stream flow, sediment monitoring and water quality with respect to physiographic classification of terrain. For example, in mountains, one non-recording precipitation gauge is required in an area of 25 km², and one stream flow gauge is required for an area of 1,000 km².

Physiological	Precip	itation		Stream		Water	
Unit	Non- Recording	Recording	Evaporation	Flow	Sediments	Quality	
Coastal Plains	900	9,000	50,000	2,750	18,300	55,000	
Mountains	25	2,500	50,000	1,000	6,700	20,000	
Interior Plains	575	5,750	5,000	1,875	12,500	37,500	
Hilly/ Undulating	575	5,750	50,000	1,875	12,500	47,500	
Polar/ Arid	10,000	100,000	100,00	20,000	200,000	200,000	

Table 9: WMO Guideline for Gauge Density (Area in Km²)

Catchment areas under various physiographic units have been estimated using GIS technique. Existing locations of stream flow and precipitation stations have been used to estimate gauge density. The computed density is then compared with WMO's recommended density to estimate number of new gauges in each catchment. A sample analysis of Gomal river basin to ascertain stream gauge requirement is shown in Figure 7. Following major and minor watersheds (in alphabetical order) across Pakistan have been analyzed;

- 1. Chenab river basin
- 2. Chitral river basin
- 3. Gilgit river basin
- 4. Gomal river basin
- 5. Haro river basin
- 6. Hunza river basin
- 7. Indus river basin
- 8. Jhelum river basin
- 9. Kabul river basin
- 10. Kanshi river basin

- 11. Kunhar river basin
- 12. Neelum river basin
- 13. Panjkora river basin
- 14. Poonch river basin
- 15. Ravi river basin
- 16. Shigar river basin
- 17. Shyok river basin
- 18. Soan river basin
- 19. Sutlej river basin
- 20. Swat river basin

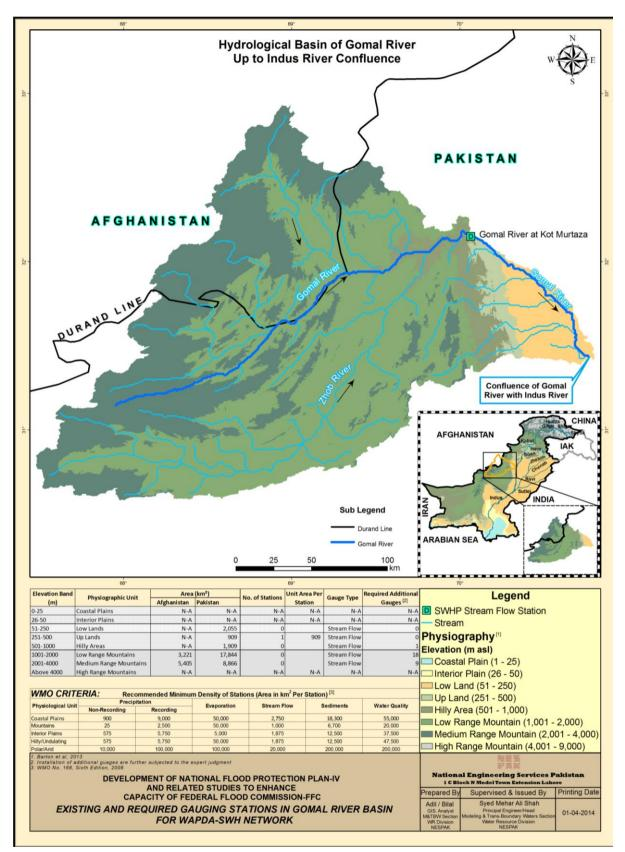


Figure 7: Analysis for New Gauges as per WMO Recommended Density in Gomal River Basin

Quantitative precipitation measurement over the catchments of the Indus tributaries and prediction of rainfall through accurate storm tracking is the gateway to effective flood forecasting and improved reservoir management under flood conditions. Use of Radars in near real time observations is essential. PMD has seven Radars installed with different specifications at various places: Islamabad, Lahore, Sialkot, Mangla, Karachi, D.I. Khan and R.Y. Khan. Due to developments in flood forecasting models, Radar grid data has become an important aspect for their reliability. Therefore, it is essential to up-grade Radars on priority basis. PMD has proposed QPM Radars at Gawadar (Balochistan), Cherat & Chitral (KP), D. G. Khan (Punjab) and Gilgit (GB areas), where no Radar coverage is available. Under current studies four new locations to install new Radars at Quetta (Balochistan), Nawabshah/Thatta (Sindh), Hangu (FATA) and Bannu (KP) and their costs have also been included in the next ten years plan. Besides, costs allocations for strengthening the 27 number observational gauges, Up-gradation of existing Radars and staff training of PMD has been included in NFPP-IV. The ranges of weather Radars of existing 7 and proposed 9 are shown in Figure 9.

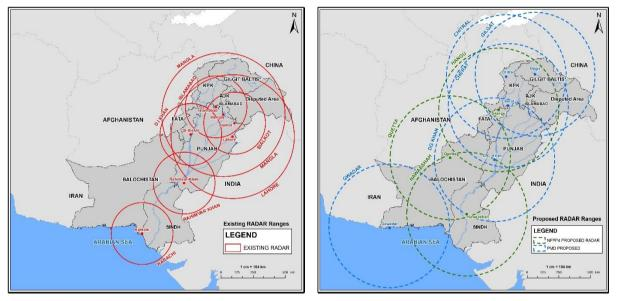


Figure 8: Ranges of Existing and Proposed Radars

Similarly, a cost provision (see Section 5.4.13) have been allocated for strengthening of WAPDA's gauging network and capacity building of the relevant staff including;

- i. Flood Telemetry Network,
- ii. SWHP river gauging network
- iii. Snow gauging network
- iv. HF Radio network

Accurate flood forecasts and warnings would be useless if dissemination could not be assured to those who require this information.

4.3.8 Trans-boundary Water Management

Trans-boundary flood risk management is imperative in shared river basins, involving both Governments. However, trans-boundary flood management is not easy to implement, as joint monitoring, forecasting and early warning, coordinated risk assessment and joint planning of measures, and appropriate legal and institutional frameworks are mandatory requirements. The trans-boundary aspects of flood management focuses on common problems, objectives and approaches of flood management in trans-boundary basins, outlines major steps in arranging trans-boundary cooperation for flood management and

presents approaches in sharing knowledge for the management of trans-boundary flood risks.

All the major rivers that run through Pakistan, originate from uplands in India except Kabul River which enters from Afghanistan. There exists Indus Water Treaty between India and Pakistan since 1960 for sharing of waters between both the countries along with mechanism for transmission of flood data/information during monsoon period. No such agreement or arrangement exists with Afghanistan.

Efforts are required to convince India under pressure for adherence to international norms to give Pakistan direct data access to real-time rainfall data in Jhelum, Chenab and Sutlej catchments and reservoir levels on eastern rivers so as to provide early warning to Pakistan.

4.3.9 Environmental Management

Floods cause major destruction to humans, infrastructure and natural environment. Adverse impacts of floods lead to disruption in biodiversity and ecological balance. Global warming is likely to increase flooding in the future. There is need to pay special attention to reduce the flood disasters. The main environmental issues include; i) loss of natural vegetation and cutting of trees, ii) poor drainage, iii) increased air and water pollution, iv) increased litter and waste, v) loss of plants and wildlife, vi) loss of aquatic habitats, and vii) reduced water quality.

The following recommendations are made:

- i. Environmental problems vary from area to area within country and even from within city, so there is need to investigate it locally.
- ii. Rules and laws are required to be formulated and implemented at Government level to mitigate environmental impacts
- iii. Particular attention should be given to deforestation in Pakistan.
- iv. Awareness and trainings for community participation should be carried out
- v. Education curriculum at university levels should have some space for environmental related issues related to disasters in general and floods in particular.
- vi. Institutional framework for environmental issues in Pakistan is the need of time. Government organizations/institutions at local level should be equipped to deal with environmental degradation caused by adverse impacts of floods.
- vii. Ministry of Climate Change and Pakistan Meteorological Department should play role in awareness campaigns for the communities.
- viii. There is a need to involve all the stakeholders (Army, NDMA, PDMAs, DCO's, PID's etc.,) for better planning and execution of plans.

4.3.10 Financial Resource Management

Financial resources management is the process of procuring, allocating and controlling financial resource of a country at the least cost with maximum benefits.

There are numerous funding agencies in the flood protection sector besides Government of Pakistan. Some of these agencies are World Bank (WB), Asian Development Bank (ADB), Islamic Development Bank (IDB), USAID, International Monitoring Fund (IMF), Japan International Cooperation Agency (JICA), etc. These funding agencies offer short-term and or long-term loans usually at soft interest rate. Investments are also offered by some of these banks or agencies particularly for construction of dams. Funds in the form of aid are also offered by USAID, friendly countries and other Charity organizations for the flood relief purpose.

However, there is a dire need now to generate funds from local resources. Recommendation has been made by FoDP to increase water charges to Rs. 1500 per acre from the currently charges of Rs. 120 per acre. For nearly 40 million acres of irrigated agriculture, this would yield Rs. 60 billion annually, probably more than sufficient for maintenance of irrigation infrastructure and flood protection works.

Some of the other possible sources, besides federal grants and donations from the local and international donors for the financial sustainability of flood management are indicated as under:

- i. Cess on irrigated land in general;
- ii. Cess on areas/land benefitting from development schemes;
- iii. Cess on big cities under protection, may be a part of utility bills;
- iv. Cess on commercial activity in the river areas;
- v. Property tax collected from the flood protected commercial establishments;
- vi. Proceeds of sand excavation leases;
- vii. Proceeds of sale/auction of timber collected from river;
- viii. Licensing/registration fees of commercial activities on river bank areas;
- ix. Licensing/registration fees of navigational activities of rivers;
- x. Contributions by Provincial Governments and Local Governments; and
- xi. Contributions by high income groups in vulnerable areas.

4.3.11 Information and Education of Stakeholders

The whole society is affected by the adverse effects of floods. At the community level, the effect is in the shape of economic loss and at the personal level, the effect can be in the shape of property loss or even life endangerment. The recent recurrent floods in Pakistan call for a community and individual level participation in flood response. Community outreach at the union council level is needed to raise awareness and basic knowledge, to understand local vulnerabilities and capacities to prepare disaster management maps, to establish community disaster management committee, and to enhance preparedness and emergency response capacities. Community participation is also important in the implementation phase of River Act.

4.3.12 Disaster Preparedness

All measures and policies taken before an event occurs that allow for prevention, mitigation, and readiness constitutes disaster preparedness. Preparedness includes designing warning systems, planning for evacuation, and reallocation, storing food and water, building temporary shelters, devising management strategies, and holding disaster drills and exercises.

NDMA, PDMAs and DDMAs are responsible for coordinating hazard risk reduction, preparedness, and responses to riverine floods, flash floods, cyclones etc. For the purpose to strengthen these institutions, a cost has been proposed for NDMA (including PDMAs, DDMA and related agencies) under NFPP-IV for education, training, preparedness and awareness of community and flood relief functions.

4.3.13 Flood Insurance

An effective way to control and restrict floodplain activities and land use is introduction of flood insurance of assets within floodplains. Currently, there is no mechanism or concept of flood insurance in Pakistan. Keeping in view haphazard population and infrastructure growth along floodplains there is a need to introduce flood insurance to compensate losses due to

flood event. A higher annual premium may be imposed to infrastructure close to high risk areas to avoid ingress of encroachments in active floodplains. Revenue generated in this way can be used to provide compensations to flood losses and managing O&M requirements of flood protection structures. Other ways of financial resource management have been described in the earlier sections of this report.

4.3.14 Unified Design Criteria for Flood Protection Structures

Flood protection works are designed and constructed in Pakistan as per non-uniform hydrologic, hydraulic, structural and geo-technical design parameters. This approach results in non-uniform factors of safety applied at each flood protection structure. An example of non-uniform safety factors for flood embankments is the varying freeboard magnitude above design high flood level (HFL) for Indus River and its major tributaries.

Under current studies, a comprehensive effort has been made to review and analyze existing design standards across the country and recommend unified design standards for various types of flood protection structures (embankments, spurs, flood protective walls, gabion walls, etc.,) in view of latest design tools and construction techniques. An example of seepage analysis through an embankment using Seep/W-Geostudio which makes use of embankment material, dimensions and permeability parameters to estimate flow lines and equi-potential lines is shown in Figure 9. Design standards developed under current studies are attached as Annex-3 of Task-A report.

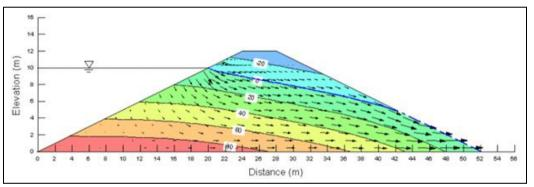


Figure 9: Piezometric Line and Pressure Head Contours in an Embankment using Seep / W-Geostudio (2007)

4.3.15 Capacity Building of Organizations/Agencies

Capacity building and institutional reforms of the organizations holding responsibility of pre and post flood management in the country are of utmost importance. This would not only help in efficient and effective achievement of tasks but would save the public/states exchequers.

Primary function of FFC is planning and monitoring of flood protection works country wide. Besides flood management, effective monitoring and evaluation of flood protection works is carried out by FFC. The extreme events of 2010-2012 highlighted the necessity of a reliable and effective monitoring system. In addition, there was a strong need of the development of automated procedures of flood situation monitoring for efficient decision making and implementation. Consequently, under the present study, it was aimed to equip FFC in performance of their functions more efficiently and effectively through development of Geographical Information System (GIS), Management Information System (MIS) and automation of flood monitoring services replacing their existing manual processing of data to perform their function. Standard software application development principles have been followed during the lifecycle of project, generally known as Software Development Lifecycle (SDLC). Under SDLC, waterfall software development technique has been implemented. The waterfall model is a sequential design process, used in software development processes, in which progress is seen as flowing steadily downwards (like a waterfall) through the phases of Planning, Requirements & Analysis, Design, Development, Testing, Deployment and Maintenance.

Keeping in view the project requirements a conceptual model of existing system and proposed system was developed. Proposed system consists of four (4) main modules. i.e., MIS, Public Website, Web GIS and FEWS Reports as presented in Figure 10. All modules interact with a central database for data communication.

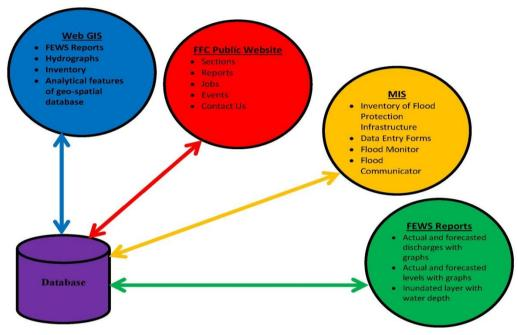


Figure 10: Main Modules of Proposed System

The following resource types have been identified along with their high and detailed level role:

- Sr. System/Database Administrator
- System Administrator
- GIS Specialist

The capacity building of other departments and organizations/agencies related to flood management particularly PIDs, NDMA, PDMAs, DDMAs, PMD, Pakistan Army etc., should be taken up on priority. The cost for such capacity building, training of professionals etc., has been proposed under current NFPP-IV.

4.4 Structural Measures

It is well recognized that complete prevention of floods or any other natural hazard is a physical impossibility, but protection from flood and its management is possible and is of vital necessity. The flood management practice regarding structural and non-structural measures taken by management of major rivers for Pakistan mainly comprises flood protection embankments/bunds, spurs, studs and protection walls. These protective measures have been constructed as a result of specific requirements to solve the local flood problems.

The nature and need of flood protection works vary due to physiographic characteristics and local conditions in different parts of Pakistan. Flood protection embankments have been constructed, wherever over-bank flooding is the major problem, while spurs have been constructed to encounter the land erosion, where this phenomenon is predominant. The existing flood management works are described briefly in the following sections;

4.4.1 Dams and Reservoirs

The role of reservoirs in flood management is very important and historic flood events (2010 & 2014) have highlighted their significance. Pakistan's western rivers have two major reservoirs, Tarbela and Mangla on Indus and Jhelum rivers, respectively playing significant role in flood mitigation.

Likewise on Indus, future dams upstream of Tarbela would provide relief in terms of reduced flood peaks. i.e., flood peak at Tarbela may get reduced by absorbing flood volumes through future reservoirs.

NFPP-IV recommends the construction of new reservoirs as per WAPDA's priority list with consensus of all provinces. The provision of cost is however, not made in the plan and is suggested to be undertaken as separate Public Sector Development Projects.

4.4.2 Embankments/Bunds, Spurs and Studs

Under the present project studies, comprehensive inventory has been developed comprising of existing flood protection infrastructure of all regions of Pakistan (Four Provinces, Gilgit-Baltistan, FATA and AJ&K) providing description/information including; reference/code number, name of river/stream/nullah, name of district, type of structure, length, height, name of the program, name of the scheme, cost, year of completion, executing agency (Federal/Provincial), etc. The physical status of existing flood protection works are given in Task-B Report.

4.4.3 Gabions and Protection/Retaining Walls

Gabions are well suited for retaining walls in hilly areas of the rivers where there are high flow velocity because of their flexibility and to make full use of readily available local material. These retaining walls are mostly used in hill torrents areas like Balochistan, Khyber Pakhtunkhwa, AJ&K and Gilgit-Baltistan. As per requirement, provision for necessary funds has been proposed under current NFPP-IV.

4.4.4 Diversions of High flows through Breaching Sections

In monsoon season, when there are exceptionally high flood flows and water levels in the rivers, embankments have to be breached to escape the excess water, resulting in damage to standing crops, loss of human and animal life, destruction of properties, dislocation of communication and unimaginable suffering of people which cannot be measured in terms of money. In this section of report, a review of breaches in flood embankments has been made. Proper investigation of such breaches is essential to avoid them and to take appropriate measures to minimize/control such breaches in future. A brief overview of existing breaching sections and possible escape/ diversion paths being studied by provinces is provided in next section.

Normally two types of breaches exist such as natural and artificial. Natural breach in rivers is accompanied by the numbers of factors, which endanger the safety of the banks of rivers. Erosion of the surface of an embankment is usually caused by the action of wind, rodent

holes, poor maintenance of wetting channel, etc. Failure of the subsurface of an embankment may be the reason of breach in rivers. Breaches at Taunsa barrage, Jampur Flood bund & Jinnah barrage (2 No's) in Punjab and Guddu barrage & Tori bund in Sindh during 2010 flood may be categorized as natural breaches.

Artificial breaches are provided to cater a situation where flood endangers the safety of hydraulic structure or bridge or nearby city. Therefore, various breaching sections provided near major hydraulic structures are operated. Table 10 shows the list of existing breaching sections on different hydraulic structures. Part A shows the breaching sections on barrages and headworks. While Part B shows the breaching sections on road bridges.

4.4.5 Diversion / Escape Channels

In Punjab all 10 barrages/headworks and some bridges on rivers have breaching sections as given in Table 10, except Taunsa barrage because canals are off-taking from both sides and road, railway, gas/oil pipe line are crossing the river. Any breach, accidental or deliberate, on either side will result in colossal damage to the private and public property. The site of breaching section is always mentioned in the flood fighting plans of Taunsa barrage at RD 1 to 2 of Link bund and RD 1 to 2 of shank of Spur 2-A, but practically it was never operated. The breaching section is now being proposed at RD 9 to 10 at shank of Spur T-2. Since the water from this breaching section will touch bank of Kachhi and D. G. Khan canals, thus a breaching section has to be provided at RD 22 to 24 of the canals. A causeway has to be constructed on Pacca road and water way has to be provided under main railway line. The bunds have to be constructed both upstream and downstream of Kachhi canal and railway line, respectively. Gates with head regulator have to be constructed on Kachhi and D.G. Khan canals both upstream and downstream of RD 22 and RD 24.

Similarly, the current breaching section near Shahdara on Ravi River is no more operational due to heavy encroachments in the surrounding areas. The opening of two bays has been proposed by Pakistan Railway. Efforts may also be required through District Government, Lahore to remove encroachments and relocate the encroachers. The scheme for opening of nine bays of Shahdara Railway Bridge titled "Enhancing Capacity of Shahdara Railway Bridge and Downstream Old G.T. Road Bridge" costing about Rs. 3,784 million was sent to Federal Government, which was deferred for till of model study.

PAR	T A: BREA	CHING SECTI	ONS ON BARRA	AGES AND	HEADWORK	3						
Sr.		Barrage /	Location RD	Coor	dinates	Critical G		Designed		n Ever Recorde	d Flood	Year of
No.	River	Headwork	of Breaching Section	Latitude	Longitude	Point	Level (ft)	Capacity (lac cusecs)	Gauge in R. L.	Discharge (cusec)	Date	Construction
		Balloki	1st) RD: 48- 49 of Madhudas Bund	31.30°	73.89°	RD: 24+100	044.50	0.05	000.00	000.050	27-09-	
1	Ravi	Headwork	2nd) RD: 11- 12 of Right Marginal Bund	31.25°	73.86°	of L.M.B	644.50	2.25	630.00	399,356	1988	-
2		Sidhnai Barrage	RD: 15-16 Right Marginal Bund	30.58°	72.20°	RD: 10+000 of L.M.B	478.00	1.75	477.60	325,000	02-10- 1988	1974
3	3 Sutlej	Islam Headwork	1st) RD: 11- 13 of Right Retired Bund	29.86°	72.56°	RD: 10+000 of L.R.B	458.00	3.00	452.20	492,581	11-11- 1955	-
			2nd) RD: 3-5 of Murphy Spur	29.84°	72.57°							
4		Suleimanki Headwork	RD: 18-19 of Right Marginal Bund	30.42°	73.83°	RD: 18+000 of RMB	575.00	3.25	571.80	598,872	08-10- 1955	-
5		Marala Headwork	RD: 5 of Right Marginal Bund	32.69°	74.45°	RD: 12+000 of L.M.B	829.00	11.00	816.00	1,100,000	26-08- 1957	1968
6	Chenab	Khanki Headwork	RD. 3-4 of Right Marginal Bund	32.42°	73.96°	RD: 5+000 of L.M.B	742.00	8.00	739.00	1,085,000	27-08- 1957	1974
7		Qadirabad Barrage	RD. 7-9 of Right Marginal Bund	32.34°	73.68°	RD: 15+000 of L.M.B	712.00	9.00	700.30	948,000	09-11- 1992	1974
8		Trimmu Headwork	RD: 16-18 Right	31.17°	72.10°	RD: 15+000 of L.M.B	500.00	6.45	492.30	943,225	07-08- 1959	1974

Sr.		Borrago /	Location RD	Coor	dinates	Critical G	Critical Gauge		Maximun	n Ever Recorde	ed Flood	Year of
No.	River	Barrage / Headwork	of Breaching Section	Latitude	Longitude	Point	Level (ft)	Capacity (lac cusecs)	Gauge in R. L.	Discharge (cusec)	Date	Construction
			Marginal Bund									
9		Panjnad Headwork	RD: 28-30 of Right Marginal Bund	29.41°	71.01°	RD: 15+000 of L.M.B	350.00	7.00	340.30	802,516	17-08- 1973	1976
10	Jhelum	Rasul Barrage	RD: 2+500 to 3+000 of Right Closure Bund	32.69°	73.51°	RD: 12+000 of L.M.B	727.40	8.50	721.30	950,000	10- 091992	1981
11	Indus	Jinnah Headwork	RD: 6+700 to 8+700 of Right Marginal Bund	32.93°	71.50°	RD: 5+000 of L.M.B	701.00	9.50	-	1,036,453 includes 100,000 from breach	30-07- 2010	1982

Pridaco	Breaching Sites	Critical Gauge Point Location	Designed Capacity	Critical Gauge		
Bridges	Breaching Sites	Critical Gauge Point Location	(lac cusecs)	Point	Level (ft)	
RIVER CHENAB						
Alexandra Bridge	Dip between Alexandra & Wazirabad Railway Road Mile 821/03	-	8.70	32°29'28.09"N	74° 5'51.13"E	
Old G.T.Road Chiniot Bridge	R.D: 2500 of Chiniot Flood Bund	5000 of Chiniot Bund (600)Rising	7.00	31°44'46.72"N	72°58'31.60"E	
Rivaz Bridge	Mile 44-45 of Jhand Chund Railway Line.	RL 526 at RD 1500 of Thatta Mahala Bund	7.00	31°24'25.42"N	72°17'25.65"	
	LEFT SIDE Shershah Flood Bund, Railway Track and Muzaffargarh Multan Metaled Road	At 3-4 KM Railway Track, 2 breaches of 500 ft each in the Bund Railway Track and the Highway	-	30° 4'29.50"N	71°18'13.99"E	
Shershah Bridge	RIGHT SIDE 1.Doaba Flood Bund (Chenab Right Bank) 2.Railway Bund. 3 Highway Flood Bund. 4. Rohari Flood Bund.	RD: 12-13. KM 9-10 of Railway Bund. Opp: KM 9-10 of Railway Flood Bund. RD: 8000-9000, RD: 14001) & RD: 20000.	-	30° 4'49.40"N	71°16'22.75"E	
Muhammadwala Bridge	Akbar Flood Bund at RD 11+000	417.5 ft.	-	-	-	
RIVER RAVI						
Shahdara Bridge	RD 56-64 of Shahdara Disty Bund	RL. 698 at Shahdara Disty. Bund	2.50	31°41'27.84"N	74°21'9.67"	

Source: Irrigation & Power department Government of the Punjab

At present, the capacity of Railway bridge and old G.T. Road bridge on Ravi river is 250,000 cusecs, whereas, the 100 year return period flood is estimated around 450,000 cusecs. The Saggian and Motorway bridges have capacities of 450,000 cusecs whereas new Ravi bridge has capacity 325,000 cusecs. Not only bays will have to be added to Railway, old and new Ravi bridges, a sizeable strip of Shahdara town will have to be relocated to provide adequate waterway for 100 year flood.

Rehabilitation and up-gradation of Trimmu barrage is, being taken-up by Head, PMO for Punjab Barrages, Rehabilitation and Modernization Projects, Lahore under Punjab Irrigated Agriculture Investment Program (PIAIP) under the supervision of PIAIP Consultants on the basis of 100 years return period flood, wherein it has been proposed to enhance the capacity of Barrage from 18,260 m³/sec to 24,774 m³/sec (645,000 ft³/sec to 875,000 ft³/sec) by adding additional bays on right side of the barrage. If the Barrage is rehabilitated and up-graded for 100 years return period flood, then there will be negligible need to operate the breaching section in future.

Indus river travels through Sindh province for a distance of about 590 km from Guddu barrage to the Arabian Sea. Indus river is an alluvial channel, highly braided, and has a slope of less than one-half foot per mile. Through natural accretion, the river has risen above the natural surface level (NSL). After year 1940, construction of bunds system and barrages on Indus River although has controlled inundation but has resulted in high peak flows. Water escaping the bund system cannot return to the river, leaving virtually all of Sindh vulnerable to floods.

These high flood peaks have increased pressures on protective bunds on all the three barrages i.e. Guddu, Sukkur and Kotri in Sindh province. No flood relief arrangements such as fuse plug and breaching section is provided on these barrages. The safety of barrages thus comes under high risk during high floods.

A feasibility study report for identifying the routes to divert excessive flood water of Indus river was conducted by Government of Sindh⁹. In this study four possible paths for breaching sections were proposed and two of them were recommended. The recommendations in the mentioned study report are as follows;

- 1. Finalizing the proposed breaching Section/ Escape route as soon as possible.
- 2. The breaching section and bypass route for Route-1 which originates about 13 km upstream of L.M.B of Guddu barrage offers a better option, as the location covers the entire Indus River reach between Guddu and Kotri Barrages. This route is therefore recommended to be adopted in the mentioned study, shown in Figure 11.
- 3. Breaching section for Route-2 emanates from Rohri North bund upstream of Sukkur barrage near Ali Wahan has also been considered to be adopted in the mentioned study as shown in Figure 12. The flood escape Route-2 starts about 8 km upstream of Sukkur barrage near village Ali Wahan. Escape flows from this breach point will flow through Nara canal.

⁹ Identifying the routes to divert excessive flood water of Indus River, February 2013, Government of Sindh.

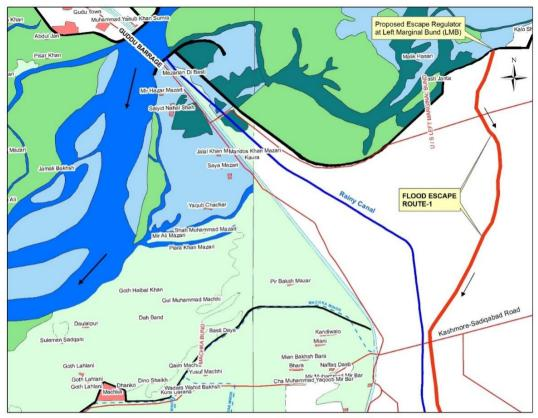


Figure 11: Escape Route-1 for Guddu Barrage

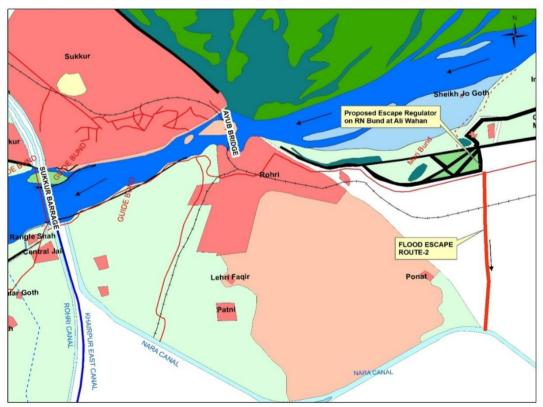


Figure 12: Escape Route 2 for Sukkur Barrage

Review of study indicates that the options are required to be further analyzed particularly with respect to:

- i) The cost of resettlement of population and relocation of major infrastructure to route the escape channel and at the disposal location
- ii) Confirmation of performance of intake structure (head regulator of proposed diversion channel) to draw the proposed flood magnitude
- iii) Confirmation of conveyance capacity through numerical and physical model tests

Sindh province is facing drought conditions frequently from last two decades due to various climatological reasons. Particularly, Tharparker area is severely affected by prolonged droughts resulting in deaths of infants and miseries. In order to minimize impacts of prolonged droughts, floods can be efficiently used by diverting excess flows to the areas of drought.

To confirm the above observations on the Flood Escape Route study, a provision of study has been made in NFPP-IV which will include detailed topographic survey, numerical and physical modeling and evaluation and modification of existing infrastructure likely to be affected.

A study on two pilot locations (Jinnah barrage & Taunsa barrage) has been conducted under current project with 1D/2D modeling approach to ascertain breach effectiveness under 2010 flood and estimate flow depths and flow paths downstream of existing breaching sections at these two locations. Locations proposed by Irrigation department in flood fighting plans of both barrages have been evaluated. Details are provided in Task-C Report.

In view of findings of 1D/2D modeling exercise, it is highly recommended to conduct a comprehensive study of all existing breaching sections to ascertain their effectiveness and possible flow paths, flow depths, flood inundation extents and velocities of breach flood flows.

An important aspect during real-time management of flood is the decision of breach in times when flood levels of river exceeds certain limiting criteria to provide safety to infrastructure and settlements. The information on flow paths downstream of a breach location are somewhat known to the flood managing departments at designated breaching locations. However, there is limited information and knowledge available with flood managing departments on unplanned breach locations. Recent flood events of 2010 and 2014 have highlighted management of breach flows downstream of an unplanned breach locations. Decision to breach an embankment at unplanned location requires detailed knowledge of topography and possible flow paths.

With the use of latest technology and GIS based assessment of topography along the areas close to flood embankments, natural flow paths can be demarked at vulnerable locations. An example of GIS based assessment of flow paths on left bank of Panjnad barrage, as shown in Figure 13 below, indicates that breach flows on left bank of Panjnad barrage (if breached naturally) would not return back to the river and would inundate the cities of Uch Sharif, Taranda Muhammad Panah, Liaquatpur, Allahabad and Khanpur.

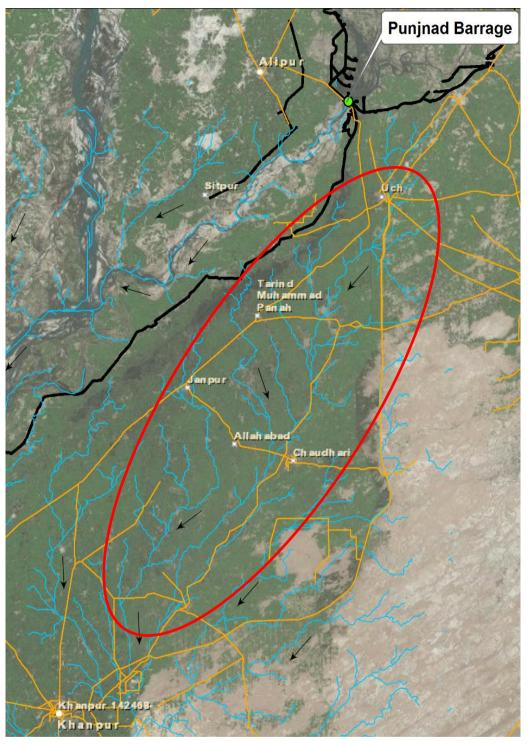


Figure 13: GIS Based Assessment of Flow paths on Left Embankment of Panjnad Barrage

4.4.6 Channel Improvements

Urban drainage systems are consolidated systems including drainage channels, networks, and pump stations within drainage basins. Channels in urban drainage system cater for larger volume of flood flows. Drastic population growth and insufficient O&M activities may cause early clogging of drainage channels and result to the malfunctioning of the drainage network.

Storm water drainage issue persists all across Pakistan in urban clusters which need proper planning and cost allocations for O&M by respective city governments. Major cities which need urgent attention towards rehabilitation and improvements in existing storm water drainage systems in view of population increase and climate change perspective have been identified under NFPP-IV studies as follows;

- i) Punjab: Lahore, Rawalpindi, Multan, Faisalabad, Sialkot, Dera Ghazi Khan and Muzaffargarh,
- ii) Sindh: Karachi, Hyderabad, Sukkur, Thatta, Jacobabad, Kashmor and Shikarpur,
- iii) Khyber Pakhtunkhwa: Peshawar and Dera Ismail Khan, and
- iv) Balochistan: Quetta, Sibi and Dera Allah Yar Khan

A typical example of drainage channels in urban areas is shown in Figure 14.



Figure 14: Drainage Channels in Urban Areas

Similarly, the adequate conveyance capacity of channel within the river results in smooth propagation of flood wave. Likewise encroachments along urban drains, main rivers are also facing same problem due to unplanned expansion of settlements and population growth along river banks resulting in bottle necks along flood flows. Under NFPP-IV studies, bottlenecks along main rivers have been identified as follows;

i) Bottleneck below Guddu Barrage due to Kacha Kharif Bund

The waterway downstream of Guddu barrage between Kashmore bund and Ghotki Feeder Canal is about 24.5 km (see Figure 15) which has been reduced to 16.9 km due to construction of Kacha Kharif bund (about 30% reduction in conveyance capacity of river). This bottleneck results in excessive pressures on embankments and increase likelihood of un-controlled breaching.

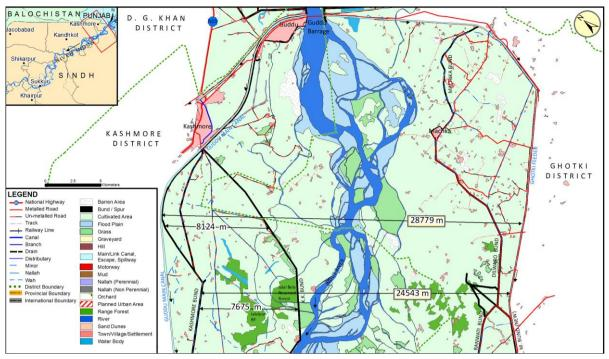


Figure 15: Bottleneck below Guddu Barrage

ii) Reduction of Indus River Conveyance Capacity near Qadirpur Area

Review of historic developments of bunds near Qadirpur Areas indicate that the construction of bunds (with intentions to reclaim agriculture land) has gradually reduced conveyance capacity of river without consideration of impact on upstream, downstream and opposite river side as shown in Figure 16. Reduction of natural conveyance capacity resulted in excessive pressures on embankments as that happened at Tori Bund in 2010 flood. It is recommended that the conveyance capacity of river should be restored through comprehensive study of overall river reach between Guddu and Sukkur barrage.

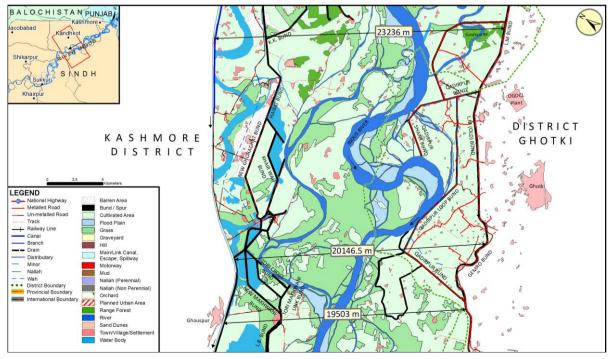


Figure 16: Reduction in Conveyance Capacity near Qadirpur

iii) River Encroachment Downstream of Sukkur Barrage

Jamsher loop bund and Faridabad bund have reduced the conveyance capacity of Indus River downstream of Sukkur barrage near Pir Jo Goth (see Figure 17). This is also a form of river encroachment by reclaiming agriculture land through construction of bunds. Such type of obstructions should be removed and strictly prohibited in future to ensure safe passage of flood.

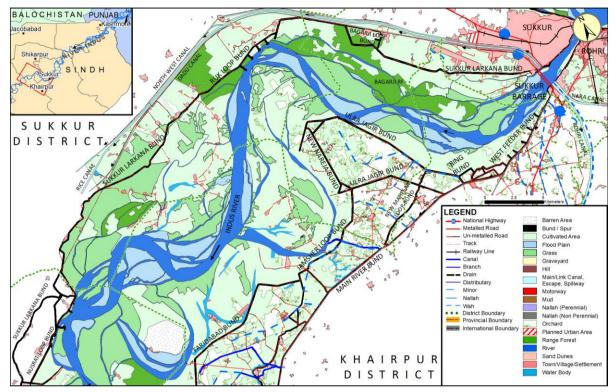


Figure 17: River Encroachment Downstream of Sukkur Barrage

5 FLOOD PROTECTION INVESTMENT PLAN

5.1 General

The consecutive five flood events i.e. from 2010 to 2014 have highlighted the need for immediate attention and a broader vision towards handling severity and variability of flood events. In recent years, vulnerability to urban flooding has increased. Due to this reason, implementation of structural flood protection measures as well as non-structural measures in the context of integrated, comprehensive and a unified flood management system is necessary during the ten years' time. In this context, FFC plays a key role in planning, execution and monitoring of flood protection plan and physical works/schemes (structural/non-structural measures) countrywide.

After the completion of three previous NFPPs, FFC planned to prepare fourth NFPP for next ten years with the help of Provinces and FLAs. Thus, the major part of the study is to prepare comprehensive Investment Schedule for the flood protection and priorities projects/schemes proposed by the Provincial and FLAs to be implemented for the next ten (10) years i.e. 2015-16 to 2024-25.

5.2 **Previous Financial Provisions**

Financial provisions are important factor for making the future Investment Schedule for flood protection measures. The projects or group of projects to be implemented were placed in

high or medium or long term priority. Allocation of funds for previous plans periods and year wise (1978-1979 to 2013-2014) release of funds through which various flood projects/ works were completed through FFC are given in Table 11and Table 12, respectively.

		Three NFPPs and N/EFP (Rs. in Millions)						
Sr. No.	ltem	NFPP-I (1978- 1987)	NFPP-II (1988- 1997)	NFPP-III (1998- 2008)	N/EFP* (2009- 2014)			
1.	Allocated Budget	1,949	11,568	11,703	4,055			
2.	Funds Actually Available/Spent	1,630	8,611	7,580	2,197			
3.	Carryover to Next Plan Period	396	2,957	4,123	1,858			
4.	Carryover Percentage to Actual Investment Plan	20 %	26 %	35 %	46 %			

Table 11: Allocation of Funds

Source: Federal Flood Commission, Islamabad. * N/EFP = Normal/Emergent Flood Programme (2008-09 to 2013-14).

Table 12: Summary of Budget Allocation and Releases under Normal/Emergent Flood Program

(Million Rupees)								
Financial Year	Allocation	Releases	Financial Year	Allocation	Releases			
1978-79	111.18	115.34	1997-98	0.00	0.00			
1979-80	147.80	145.62	1998-99	400.00	319.56			
1980-81	200.00	199.31	1999-00	300.00	290.82			
1981-82	300.00	219.31	2000-01	200.00	50.00			
1982-83	266.60	252.37	2001-02	58.03	57.78			
1983-84	229.00	166.24	2002-03	45.17	42.822			
1984-85	130.00	129.99	2003-04	350.00	348.74			
1985-86	175.29	172.96	2004-05	500.00	497.50			
1986-87	178.70	178.64	2005-06	800.00	753.29			
1987-88	150.00	149.96	2006-07	950.00	947.22			
1988-89	89.68	89.67	2007-08	1,381.84	884.61			
1989-90	74.44	74.44	2008-09	860.17	815.32			
1990-91	85.00	85.00	2009-10	575.11	78.36			
1991-92	50.00	50.00	2010-11	735.80	276.71			
1992-93	50.00	50.00	2011-12	844.19	567.10			
1993-94	39.99	39.99	2012-13	900.00	419.33			
1994-95	313.39	313.39	2013-14	1,000.00	855.53			
1995-96	100.00	100.00	2014-15	1,000.00	851.477 *			
1996-97	0.00	2.84	Total	13,591.38	10,591.25			

Source: Federal Flood Commission, Islamabad. * Upto May 2015

5.3 Investment Schedule for NFPP-IV

5.3.1 Identification, Evaluation and Selection of Flood Protection Schemes

Collection of Proposed Projects/Schemes

Immediately after the start of the project, a request was transmitted to all stakeholders to provide proposed projects to be undertaken during the next ten years (2015-2016 to 2024-2025) through WCAP. In addition to above, the efforts have been made to obtain the required information through meetings with concerned officials and field surveys. A total number of 908 projects, estimated to cost Rs. 150,084 million were proposed by the Provincial and FLAs under NFPP-IV as given in Table 13.

Sr. No.	Departments / Federal Line Agencies	Number of Projects	Estimated Cost (Rs. Million 2014-2015 Price Level)
1.	Punjab Irrigation	81	42,588
2.	Sindh Irrigation	71	25,450
3.	Khyber Pakhtunkhwa Irrigation	83	32,432
4.	Balochistan Irrigation	525	41,024
5.	Gilgit-Baltistan Region	29	1,931
6.	FATA Irrigation & Hydel Power	72	3,098
7.	AJ&K Irrigation & Small Dams	47	3,561
	Total	908	150,084

Table 13: Proposed Projects/ Schemes and Associated Costs Collected Under NFPP-IV Studies

Similarly, different Federal Departments and Organizations (PMD, WAPDA, Climate Change Division, NHA, NDMA and Pakistan Railways) have proposed/suggested certain nonstructural measures/studies. The number of projects proposed/suggested by each department/ organization is listed in Table 14.

Sr. No.	Departments/Organizations	Number of Projects/Studies
1	Climate Change Division	4
2	PMD	6
3	WAPDA	6
4	NHA	10
5	NDMA	4
6	Pakistan Railways	9

Table 14: Summary of Non-structural Projects

Selection Criteria and its Application

A scheme for which sound technical details (location map, layout plan, cross sections, engineering details, etc.,) and economic details (capital costs, O&M costs, benefits, etc.,) are not provided by PID for the Consultants evaluation, its flood mitigation impact has been estimated through qualitative screening and engineering judgment by the Consultant after site verification, if possible. A scheme having high flood mitigation impact has been selected for feasibility studies in NFPP-IV. If a scheme cannot qualify for its high flood mitigation impact, it has been deferred/rejected.

After following above mentioned procedures, the cost of the scheme that has been provided by PIDs has been evaluated through unit costs of particular flood protection scheme that is being computed under NFPP-IV studies for typical designs. If the cost of the proposed scheme is comparable with Consultants estimate (with 10-15% difference) the scheme has been selected, else the scheme has been deferred and added to list of schemes whose feasibility study is required for reasonable cost estimates.

The last evaluation of scheme is its economic justification. The damage factors that have been developed under current studies (Refer to report on Task-B, Volume II) have been used to quantify the benefits that are expected through implementing the scheme. A scheme having benefit to cost ratio more than unity is selected for inclusion in list of schemes that would be implemented in next 10 years through NFPP-IV.

Selected Schemes/Projects

The selection criteria, mentioned above, have been applied. The summary of schemes and projects that have been selected for NFPP-IV is given in Table 15. The summary of type of projects/schemes is given in Table 16.

Sr. No.	Departments / Federal Line Agencies	Number of Schemes	Estimated Cost (Rs. Million 2014-2015 Price Level)
1	Punjab Irrigation Department	52	23,350
2	Sindh Irrigation Department	51	21,351
3	Khyber Pakhtunkhwa Irrigation Department	72	20,000
4	Balochistan Irrigation Department	259	17,700
5	Gilgit-Baltistan Region	29	1,932
6	FATA Irrigation & Hydel Power	72	3,098
7	AJ&K Irrigation & Small Dams	47	3,561
	Sub-Total	582	90,992
8	PMD (6 Nos. Projects/Studies)	-	4,505
9	WAPDA (6 Nos. Projects/Studies)	-	2,297
10	NHA (8 Nos. F. Studies)	-	-
11	Climate Change Division (4 Nos. Studies)	-	30
12	NDMA (4 Nos. Projects/Works)	-	6,500
12	Pakistan Railways (Bridges + Bunds Improvements)	-	450
	Total		104,774

Table 15: Summary of Selected Projects/Schemes for NFPP-IV

Table 16: Selected Types of Projects/Schemes

Departments / Organizations	Type of Schemes	Number of Schemes/Projects			
Punjab Irrigation Department					
1	Flood Protection Work	29			
2	Construction of Spur	17			
3	Feasibility Study	6			
Sindh Irrigation Depa	Sindh Irrigation Department				
1	Flood Protection Work	37			
2	Restoration	10			
3	Construction of Spur	4			
Khyber Pakhtunkhwa Irrigation Department					
1	Flood Protection Work	62			
2	Construction of Spur	6			
3	Feasibility Study	4			
Balochistan Irrigation Department					
1	Priority Scheme	213			
2	Flood Management	42			
3	Feasibility Study	4			
Gilgit-Baltistan Regio					
1	Flood Protection Work	26			
2	Feasibility Study	3			
AJ&K Irrigation and					
1	Flood Protection Scheme	43			
2	Feasibility Study	4			
FATA Irrigation & Hy	FATA Irrigation & Hydel Power				
1	Flood Protection Work	70			
2	Construction of Spur	2			

Departments / Organizations	Type of Schemes	Number of Schemes/Projects			
Pakistan Meteorolog	Pakistan Meteorological Department				
1	Strengthening, Installation, Up gradation of Equipment/Networks & FEWS	6			
WAPDA					
1	Strengthening, Installation, Up gradation of Equipment/Networks (SWHP & Telemetric, etc.)	6			
National Highway Authority					
1	Feasibility Study	8			
Climate Change Division					
1	Feasibility Study	4			
National Disaster Management Authority					
1	Projects/Works	4			
Pakistan Railways					
1	Model Studies for Nine Railways Bridges	9			
2	Improvements in Number of Flood Protection Bunds all over the Country.				

5.3.2 Prioritizing of Schemes and Phasing

Need for Prioritizing

Out of total 908 flood protection schemes/works proposed by the departments of four provinces, FATA, AJ&K and Gilgit-Baltistan, 582 schemes have been selected after passing through a scrutiny process for their selection based on technical and economic details. Since, plan is to be implemented in next 10 years (2015-25) and it would not be possible to start executing all the schemes/projects included in the plan from 1st or 2nd year of its implementation because of numerous managerial and financial constraints, thus there is a need to set the execution priority for each of the schemes/works on the basis of their urgency/requirement and impact.

After setting-up the execution priority of works and expected beginning and completion of schemes/studies, the phasing of investment over next 10 years has been determined for implementation of NFPP-IV. The cost for each activity during each of 10 years have been summed up to determine financial requirements to be arranged for each of next 10 years from 2015-16 to 2024-25.

Year-wise financial requirements for next 10 years; 2015-16 to 2024-25, would help federal and provincial governments and concerned departments/agencies to mobilize, in time, for arranging the necessary approval, appropriate funding and other pre-implementation works for the execution of proposed schemes/studies etc., according to the implementation schedule proposed in NFPP-IV.

Fixation of Priority

There are certain flood protection projects/schemes/studies that need to be implemented on top priority basis in order to achieve the objective of country-wide flood management at the earliest possible time. Thus, an implementation plan based on best managerial judgment and engineering skill, assigning priority to each of selected schemes as Top priority to achieve Short term goals, High priority to achieve Medium term goals, and Medium priority to achieve Long term goals, has been developed. These are briefly described as below.

Top Priority - Short Term Measures

The following types of schemes/projects have been assigned as Top Priority as short term measures:

- i. Completion of on-going projects,
- ii. Strengthening and re-modeling of existing flood protection works in the most vulnerable or problematic areas,
- iii. Up-gradation/strengthening of river gauging network and flood early warning and forecasting system, and
- iv. Revision of SOPs for existing reservoirs, and
- v. Implementation of floodplain legislation (River Act).

High Priority – Medium Term Measures

The following types of schemes/projects have been assigned High Priority as medium term measures:

- i. To revive the original capacity of barrages/bridges and enhance the existing system capacity of river reaches, hydraulic structures, embankment (top levels) to bear floods above their existing design magnitudes,
- ii. Strengthening and re-modeling of existing flood protection works (not covered under Top Priority I) in all over the country,
- iii. Design/construction of new works as per unique design standards with respect to hydrologic, hydraulic, structural, geotechnical investigations, etc.,
- iv. Watershed management/land use control in the uplands of all the concerned rivers.

Medium Priority – Long Term Measures

All the remaining works (not covered under Top priority and High Priority) falling in the areas with lesser flood threat and low level of damages have been placed in Medium Priority III as long term measures.

5.3.3 Investment Schedule/Plan

Previous National Flood Protection Plans including foreign funded/aided projects, indicated priority-wise projects to be undertaken. Priority was based on proposals given by the Provincial Irrigation Departments and Federal Agencies/Organizations. During course of preparation of NFPP-IV, for the period 2015-16 to 2024-25, 908 projects/schemes were proposed by the PIDs and FLAs out of which 582 projects/Schemes have been selected with estimated cost of Rs 90,992 million.

Presently, the urgent flood protection works are being undertaken through GoP funded Normal/Emergent Flood Protection Programme under PSDP on yearly basis, which are planned and executed by the Provinces and Federal Administered Areas (Table 12). As per previous practices in the country, due to financial constraints many of proposed projects could not be executed (2009-2014) and some of the on-going projects are to be completed during implementation of NFPP-IV during period 2015-16 to 2024-25. Again this time, the priority is given to ongoing works.

A summary of Investment Schedule is provided in Table 17. The yearly phasing of investment schedule is presented in Table 18 and the project wise details are given in Annex-1.

In addition, as mentioned in earlier sections of this report, there are certain projects that are proposed by the Federal Agencies / Organizations without any cost estimates. Since these

are the projects of high priority, thus are recommended for their feasibility studies as given in Table 19. Further, there are some projects, proposed by PIDs and FLAs having very high estimated cost. These are also included in Table 19 for further studies. Necessary description on various investment categories mentioned in Table 19 are provided in the later Sections of this report.

5.4 Description on Investment Categories

5.4.1 Completion of On-Going Projects/Liability

A number of flood protection projects are presently under implementation and will require additional funds for their completion. High priority is required to be given for the completion of on-going projects. From 2008 to 2013, FFC have started 174 projects with an estimated cost of Rs. 5,001 million. The completed projects are given in Table 20. At present, 56 projects are on-going on which Rs. 884.70 million have already been spent and an additional amount of Rs. 750.75 million is required to complete these projects in first three years of NFPP-IV (2014-2016), as shown in Table 21.

Table 17: Category-wise Investment Plan for NFPP-IV: 2015-16 to 2024-25

			Proposed Investments										
Sr.	Proposed Interventions in Next Ten Years	Estimated			Feder	al Ministries/	Agencies				Provi	ncial Department	s
No.	Proposed interventions in Next Ten Tears	Cost (Rs. in								Estimated Cost (Rs. in Million)			
		Million)	FFC	NDMA	CCD	Pakistan Railways	Gilgit - Baltistan	FATA	AJ&K	Punjab	Sindh	Khyber Pakhtunkhwa	Balochistan
Т					Structu	Iral Measures	6						
1.	Construction of Proposed Flood Protection Works.	91,743	2,571	-	-	-	1,893	3,036	3,490	22,883	20,924	19,600	17,346
2.	Flood Management Structures Across Hill Torrents and Flood Generating Nullahs.	26,371	527	-	-	-	1,661	3,144	1,387	6,674	2,222	3,949	6,807
3.	Feasibility & Detailed Design Studies of Barrages and Hydraulic Structures.	1,500	1,500	-	-	-	-	-	-	-	-	-	-
4.	Master Planning, Feasibility Studies, and Detailed Designing Studies.	3,000	3,000	-	-	-	-	-	-	-	-	-	-
5.	Physical Hydraulic Model Study for Major Railway Bridges and Improvements of Existing Flood Protection Facilities of Pakistan Railway.	450	20	-	-	430	-	-	-	-	-	-	-
6.	Physical Hydraulic Model Study for Selected Reaches of Major Rivers.	200	200	-	-	-	-	-	-	-	-	-	-
7.	Measures for GLOFs & Land Sliding in Hilly Areas.	1,000	-	-	-	-	350	100	200	100	50	100	100
8.	Remodeling & Proper Maintenance of Drainage System.	9,763	-	-	-	-	-	-	-	-	9,763	-	-
9.	Coastal Flood Protection Works.	1,622	-	-	-	-	-	-	-	-	800	-	822
10.	Flood Mitigation, Channelization and Execution of the Lai Nullah Project (Only Flood Component).	16,000	-	-	-	-	-	-	-	16,000	-	-	-
11.	Studies for Proper Town Planning in Future and Improving the Existing Storm Drainage System of Urban Areas.	1,000	-	-	-	-	-	-	-	350	350	150	150
12.	Provision of Annual Funds under Provincial ADPs for Flood Fighting Activities during Flood Season and Procurement & Repair of Flood Fighting Equipment & Machinery under PIDs.	5,000	-	-	-	-	200	200	200	1,100	1,100	1,100	1,100
	Sub-Total (I)	157,649	7,818	0	0	430	4,104	6,480	5,277	47,107	35,159	24,949	26,325

			Proposed Investments											
Sr.		Estimated	Estimated Federal Ministries/Agencies							Provincial Departments				
No.	Proposed Interventions in Next Ten Years	Cost (Rs. in			Estima	ted Cost (Rs.	in Million)			Estimated Cost (Rs. in Million)				
		Million)	FFC	NDMA	CCD	Pakistan Railways	Gilgit - Baltistan	FATA	AJ&K	Punjab	Sindh	Khyber Pakhtunkhwa	Balochistan	
Ш	Non-structural Measures													
1.	Up-gradation & Expansion in the Existing Flood Forecasting and Warning System of PMD.	4,505	4,505	-	-	-	-	-	-	-	-	-	-	
2.	Up-gradation, Installation and Expansion in the Existing Gauging System of WAPDA.	2,297	2,297	-	-	-	-	-	-	-	-	-	-	
3.	Study to be Conducted for Removal of Encroachments in major Rivers & Hill Torrents and Procurement of LiDAR's.	750	750	-	-	-	-	-	-	-	-	-	-	
4.	Study and Implementation Cost for Development of Watershed Management in Upper Catchment Areas of Rivers & Hill Torrents.	4,500	-	-	-	-	800	500	800	400	400	800	800	
5.	Disaster Management Activities by NDMA, Rescue and Relief.	6,500	-	6,500	-	-	-	-	-	-	-	-	-	
6.	Study for Drought Management	50	50	-	-	-	-	-	-	-	-	-	-	
7.	Feasibility/Technical Studies for Ramsar Sites.	30	-	-	30	-	-	-	-	-	-	-	-	
8.	Capacity Building for All Institutions Dealing with Flood Management in the Country.	1,380	380	-	-	-	50	50	50	300	300	100	150	
	Sub-Total (II)	20,012	7,982	6,500	30	0	850	550	850	700	700	900	950	
	Total (I+II)	177,661	15,800	6,500	30	430	4,954	7,030	6,127	47,807	35,859	25,849	27,275	

Table 18: Ten (10) Years Investment Plan

		Ten Years Plan Period (Rs in Million)										
Sr. No.	Description	Estimated Cost (Rs. Million)	Cost 2016 2017 2018								2024- 2025 5)	
I	Structural Measures											
1.	Construction of Proposed Flood Protection Works.	91,743	10,382	14,767	17,803	15,692	11,909	8,778	5,864	3,154	2,008	1,386
2.	Flood Management Structures Across Hill Torrents and Flood Generating Nullahs.	26,371	1,319	3,956	3,955	5,274	3,428	2,637	2,110	1,582	1,319	791
3.	Feasibility & Detailed Design Studies of Barrages and Hydraulic Structures.	1,500	300	600	600	-	-	-	-	-	-	-
4.	Master Planning, Feasibility Studies, and Detailed Designing Studies.	3,000	400	600	1,200	800	-	-	-	-	-	-
5.	Physical Hydraulic Model Study for Major Railway Bridges and Improvements of Existing Flood Protection Facilities of Pakistan Railway.	450	20	40	125	100	100	65	-	-	-	-
6.	Physical Hydraulic Model Study for Selected Reaches of Major Rivers.	200	40	80	80	-	-	-	-	-	-	-
7.	Measures for GLOFs & Land Sliding in Hilly Areas.	1,000	50	100	150	150	230	100	80	60	50	30
8.	Remodeling & Proper Maintenance of Drainage System.	9,763	2,147	1,018	839	2,232	206	-	-	-	-	-
9.	Coastal Flood Protection Works.	1,622	32	81	162	243	324	324	244	162	50	-
10.	Flood Mitigation, Channelization and Execution of the Lai Nullah Project (only Flood Component).	16,000	2,000	4,000	5,000	5,000	-	-	-	-	-	-
11.	Studies for Proper Town Planning in Future and Improving the Existing Storm Drainage System of Urban Areas.	1,000	50	50	100	150	150	150	100	100	100	50
12.	Provision of Annual Funds under Provincial ADPs for Flood Fighting Activities during Flood Season and Procurement & Repair of Flood Fighting Equipment & Machinery under PIDs.	5,000	250	250	250	250	1,500	750	500	500	500	250
	Sub-Total (I)	157,649	18,097	26,066	30,696	31,043	17,953	12,804	8,898	5,558	4,027	2,507

			Ten Years Plan Period (Rs in Million)									
Sr.	Description	Estimated Cost	2015- 2016	2016- 2017	2017- 2018	2018- 2019	2019- 2020	2020- 2021	2021- 2022	2022- 2023	2023- 2024	2024- 2025
No.	Description	(Rs. Million)		Z017			2020 ligh Priorit	=	2022	Medium		2025
		(,		Term Mea			n Term Me		(Long Term Measures)			5)
=			Non-Struc	tural Meas	ures							
1.	Up-gradation & Expansion of meteorological and RADAR network of PMD	4,205	250	550	980	1,205	550	270	200	100	50	50
1a.	Up gradation of Flood Early Warning System (FEWS) with studies on RADAR calibration and QPF improvement	300	150	75	75							
2.	Up-gradation, Installation and Expansion in the Existing Gauging System of WAPDA.	2,297	480	447	370	450	300	120	70	30	15	15
3.	Study to be Conducted for Removal of Encroachments in major Rivers & Hill Torrents and Procurement of LiDAR's.	750	175	230	200	145	-	-	-	-	-	-
4.	Study and Implementation Cost for Development of Watershed Management in Upper Catchment Areas of Rivers & Hill Torrents.	4,500	-	400	600	650	975	975	650	100	100	50
5.	Disaster Management Activities by NDMA, Rescue and Relief.	6,500	700	1,000	1,100	1,000	900	500	400	300	300	300
6.	Study for Drought Management	50	50	-	-	-	-	-	-	-	-	-
7.	Feasibility/Technical Studies for Ramsar Sites.	30	-	15	15	-	-	-	-	-	-	-
8.	Capacity Building for All Institutions Dealing with Flood Management in the Country.	1,380	-	50	135	150	250	240	207	138	110	100
	Sub-Total (II)	20,012	1,805	2,767	3,475	3,600	2,975	2,105	1,527	668	575	515
	Total (I+II)	177,661	19,902	28,833	34,171	34,643	20,928	14,909	10,425	6,226	4,602	3,022

Department/ F. Agencies	Sr. No.	Name of Projects or Problem Areas
	1	Channelization of Palkhu and Aik Nullahs up to u/s of Khanki Headworks.
	2	Strengthening / Raising of Flood Bunds in D. G. Khan Irrigation Zone
Punjab Irrigation	3	Improvements of Flood Bunds of Haveli Canal Circle in Multan Zone
Department	4	Channelization of Deg Nullah
	5	Raising Banks of River Jhelum D/S Mangla to Protect Jhelum City & Cantt. on right bank and Sarai Alamgir up to Pind Dadan Khan (opposite) on left bank (2 Nos Projects)
	1	Hill Torrents Flood Mitigation for Jacobabad Kashmore Area
	2	Development of Retardation Basin for River Indus in Lakhi Range Near Manjhand
Sindh Irrigation Department	3	Development of Routes to Divert Excessive Flood Water of River Indus
	4	Up-Gradation & Capacity Enhancement of Kotri Barrage
	5	Drought Management Study
	1	Flood Protection of Nowshera City and Cantt. Areas (Study Both Banks of Kabul River)
Khyber Pakhtunkhwa	2	Improvement of Rod Kohi (Hill Torrents) System in D.I. Khan Division and Including Ramak – D.I. Khan Road Section of Indus Highway (PID & NHA)
Irrigation Department	3	Feasibility Study (Survey and Model Study) of Indus River from Chashma Barrage to Ramak Boundary
	4	Feasibility Study of Kabul River from Peshawar to M1 Bridge and from M1 Bridge to Nowshera City
	1	Feasibility Study of Tangi Warsari Toi Storage Dam (Zhob)
Balochistan	2	Flood Management Scheme - Sagar Koh Panjgoor District (Feasibility Study)
Irrigation	3	Feasibility Study of Gaddi Bar Storage Dam (Loralai)
Department	4	Study for Effluent Disposal of Nasirabad
	5	Flood protection structure in Kashmore on Eastern & South Eastern side of Kashmore
	1	Land slide problem along Hunza River (L/S) - Miachare Nagar (Feasibility Study)
Gilgit-Baltistan Areas	2	Feasibility Study and Detailed Design for all Major Rivers and Nullahs, Ghizar District
	3	Construction of flood protective works in Astore District
	1	Protection of Khari Sharif and adjoining areas along Jhelum River, Mirpur and Bhimber Districts
Irrigation & Small Dams, AJ&K	2	Construction of Flood Protection Works along both banks of Mahl Nullah, District Bagh
	3	Flood Protection Works along Jhelum and Neelum Rivers in Muzaffarabad, Hattian and Neelum Districts (2 No's Projects).
PMD	1	Up-Gradation of FEWS with inclusion of QPF Model and River Flow Model upstream Tarbela Dam

Table 19: Projects Recommended for Studies und	der NFPP-IV
--	-------------

Department/ F. Agencies	Sr. No.	Name of Projects or Problem Areas				
WAPDA	1	Improvements in Flood Telemetric and Snow Gauging Networks				
WAFDA	2	easibility Study - Chiniot Dam Project on Chenab River				
	1	Feasibility Study of Sukkur Barrage to Kotri Barrage Reach, Indus River (PID)				
	2	Rojhan-Mithan Kot–DG Khan-Ramak Road Section - Hill Torrents Study (N-55)				
	3	Hub - Gawadar Section of Makran Coastal Highway - Hill Torrent Study (N-10)				
National Highway	4	District Qila Saifullah Road Section - Hill Torrent Study (N-55)				
Authority	5	Multan – Muzaffargarh Section (N-70) Including Major Bridges on Indus and Chenab Rivers in the Vicinity				
	6	Improvement of Road Section from D.I. Khan Division to Peshawar (N-55) Including Kohat Hill Torrents (NHA & PID)				
	7	Hub - Khuzdar Section of Highway N-25 Hill Torrent Study				
	8	Balochistan NHA Roads in All Districts - Hill Torrent Study				
	1	Technical Feasibility Study – Taunsa Barrage Ramsar Site				
Climate Change	2	Technical Feasibility Study – Indus Dolphin Reserve Ramsar Site				
Division (WWF Pakistan)	3	Technical Feasibility Study – Patisar Lake at Lal Suhanra National Park Ramsar Site				
	4	Technical Feasibility Study – Chotiari Reservoir Ramsar Site				
Miscellaneous Studies	1	Studies for new Design Criteria and Flood Limits of Cross Drainage Structures and Bridges on Major Rivers.				

Table 20: Executed Projects during 2008-2013

Province/Federal	-	ct Started 2008	-	Projects Completed During 2008 – 2013			
Agency	No. of Project	Total Estimated Cost (Rs. Million)	No. of Projects	Total Estimated Cost (Rs. Million)			
Punjab	13	2,466	11	2,292.20			
Sindh	10	1,309	7	850.43			
KP	24	518	21	508.17			
Balochistan	76	253	40	229.29			
FATA	34	164	26	141.01			
GB Areas	11	164	8	106.22			
AJ&K	6	127	5	122.93			
Total	174	5,001	118	4,250.25			

Table 21: Summary of Ongoing Projects

Province/Federal Agency	No. of Projects	Total Estimated Cost (Rs. Million)	Cost Already Incurred (Rs. Million)	Balance Cost (Rs. Million)
Punjab	2	687.73	513.93	173.80
Sindh	3	771.45	312.88	458.57
KP	3	23.44	13.61	9.83
Balochistan	36	32.58	8.88	23.71
FATA	8	35.23	12.23	22.99
GB Areas	3	71.44	13.66	57.78
AJ&K	1	13.58	9.51	4.07
Total	56	1,635.45	884.70	750.75

5.4.2 Construction of Flood Protection Structures/Works of Major & Other Rivers

Problem

Flood protection structures/works, bunds and studs were evolved with the development of major irrigation structures. Flood bunds are important river works constructed generally with earthwork to contain the river spills and protect the population situated on their country side. There is a complex system of flood protection and training works along Indus River system, which provides protection to villages and population clusters along floodplains from high magnitude flood flows besides erosion control. Indus River and its tributaries are having erodible lithological formations which continue altering their flow paths. Floodplain areas considered safe in some period become unsafe due to morphological behaviors which raise requirement of flood protection works.

Solution

The construction of 582 flood protection structures/works for checking spill and erosive action in those reaches of major & other rivers are proposed. For this purpose an amount of Rs. 90,992 million is proposed in NFPP-IV. A summary of proposed flood protection works in various river reaches are provided in Table 22. Reach wise details of schemes are provided in Annex-1.

A: P	UNJAB		· · ·	· · · · ·
Sr. No.	River	River Reach	No. of Schemes	Allocated Cost
1	Indus	Jinnah - Taunsa	6	895
1	indus	Taunsa - Guddu	17	5,279
2	Jhelum	Mangla - Malakwal	2	645
2	Jilelulli	Malakwal - Trimmu	1	392
		Marala – Qadirabad	2	3,810
3	Chenab	Qadirabad - Trimmu	6	2,787
		Trimmu - Panjnad	9	3,320
4	Ravi	Kot Nainan - Balloki (Deg Nullah)	4	5,498
4	Navi	Balloki - Sidhnai	1	175
5	Sutlej	Ferozpur - Suleimanki/Islam	4	550
		Total	52	23,350
B:S	INDH			
Sr.	River	River Reach	No. of	Allocated
No.	KIVEI		Schemes	Cost
		Guddu - Sukkur	13	3,977
1	Indus	Sukkur - Kotri	36	17,186
		Kotri - Sea	2	188
		Total	51	21,351
	HYBER PAKHT	UNKHWA		
Sr.	River/Basin	River Reach	No. of	Allocated
No.			Schemes	Cost
1	Indus	Tarbela - Attock & Chashma - Ramak	10	4,966
2	River Basin	Kurram, Tochi and Gambila	15	1,410
3	Kabul Basin	Kabul Basin	17	3,195
4	Areas	Swat, Shangla, Dir and Chitral Basin	5	2,750
5	Areas	Hazara Area	8	1,300
6	Areas	Kohat Basin (Karak and Hangu Area)	5	1,010
7	Gomal Basin	D.I. Khan Hill Torrents Area	1	4,610
8	Areas	Swabi	6	250
9	Areas	Mardan and Malakand	5	509
		Total	72	20,000

Table 22: Summary of Proposed Flood Protection Works in Various River Reaches

(Cost in Million Rupees)

D : B/	D : BALOCHISTAN									
Sr. No.	Districts	No. of Schemes	Allocated Cost							
1	Dera Bugti, Dhadar/Kachhi/Lahri, Gawadar	24	3,161							
2	Hub/Lasbella, Khuzdar, Killa Saifullah	55	1,544							
3	Kohlu/Barkhan, Loralai, Mastung	43	2,527							
4	Nushki/Chagai, Quetta, Sibi/Harnai, Turbat/Kech	74	1,994							
5	Uthal/Lasbella, Ziarat, Canal System	63	8,474							
	Total	259	17,700							
E : GI	LGIT-BALTISTAN									
Sr. No.	Districts	No. of Schemes	Allocated Cost							
1	Gilgit, Hunza, Khizar, Diamer, Astore, Skardu, Ghanche and Khaplu	29	1,932							
	Total	29	1,932							
F:FE	F : FEDERALLY ADMINISTERED TRIBAL AREAS									
Sr. No.	Agencies	No. of Schemes	Allocated Cost							
		••••••	0000							
1	Bajaur, Khyber, Kurram, Mohmand	32	1,971							
	Bajaur, Khyber, Kurram, Mohmand Orakzai, North Waziristan, South Waziristan									
1		32	1,971							
1 2	Orakzai, North Waziristan, South Waziristan	32 25	1,971 714							
1 2 3	Orakzai, North Waziristan, South Waziristan FR Peshawar, FR Kohat, FR Bannu	32 25 7	1,971 714 229							
1 2 3 4	Orakzai, North Waziristan, South Waziristan FR Peshawar, FR Kohat, FR Bannu FR Lakkai, FR Tank, FR D.I. Khan	32 25 7 8	1,971 714 229 184							
1 2 3 4	Orakzai, North Waziristan, South Waziristan FR Peshawar, FR Kohat, FR Bannu FR Lakkai, FR Tank, FR D.I. Khan Total	32 25 7 8	1,971 714 229 184							
1 2 3 4 G:A 2 Sr.	Orakzai, North Waziristan, South Waziristan FR Peshawar, FR Kohat, FR Bannu FR Lakkai, FR Tank, FR D.I. Khan Total ZAD JAMMU & KASHMIR	32 25 7 8 72 No. of	1,971 714 229 184 3,098 Allocated							
1 2 3 4 G: A 2 Sr. No.	Orakzai, North Waziristan, South Waziristan FR Peshawar, FR Kohat, FR Bannu FR Lakkai, FR Tank, FR D.I. Khan Total ZAD JAMMU & KASHMIR Districts	32 25 7 8 72 No. of Schemes	1,971 714 229 184 3,098 Allocated Cost							
1 2 3 4 G : A 2 Sr. No. 1	Orakzai, North Waziristan, South Waziristan FR Peshawar, FR Kohat, FR Bannu FR Lakkai, FR Tank, FR D.I. Khan Total ZAD JAMMU & KASHMIR Districts Bhimber, Mirpur, Kotli, Sundhonti, Ponch Haveli, Bagh, Muzaffargarh/Hattian, Neelum Total	32 25 7 8 72 No. of Schemes 30	1,971 714 229 184 3,098 Allocated Cost 2,352							
1 2 3 4 G : A 2 Sr. No. 1	Orakzai, North Waziristan, South Waziristan FR Peshawar, FR Kohat, FR Bannu FR Lakkai, FR Tank, FR D.I. Khan Total ZAD JAMMU & KASHMIR Districts Bhimber, Mirpur, Kotli, Sundhonti, Ponch Haveli, Bagh, Muzaffargarh/Hattian, Neelum	32 25 7 8 72 No. of Schemes 30 17	1,971 714 229 184 3,098 Allocated Cost 2,352 1,209							

5.4.3 Flood Management Structures across Hill Torrents

Problem

There are thirteen (13) major hill torrent areas of Pakistan having considerable potential for conservation and development. The hill torrents bring in flashy floods of shorter durations and higher magnitudes. Unpredictable and erratic nature of floods and high silt contents pose a serious challenge to ingenuity of flood planners for their economic management. The behaviour and development potential of a hill torrent depend upon a number of interacting factors like, hydrometeorology, catchment characteristics, physiographic features of piedmont area, existing water uses and agricultural potential of available land resources.

Solution

An orderly and integrated study of flood management of hill torrents. Special attention should be given to determine the land and water resources which are considered as the key elements for development of irrigation system of hill torrent areas. For flood management across hill torrents studies are proposed to identify the opportunities of small storages/delay action dams, flood flows management structures/regulators for flood mitigation along with agricultural benefits. Beside studies, implementation costs for already identified feasible locations is also proposed. The funds of Rs. 21,200 million are proposed in NFPP-IV for the next ten years for this purpose. Funds distributions are given in Table 23.

Hill Torrents Areas	Number of Projects	Estimated Cost (Rs Million)
Punjab	15	6,674
Sindh	17	2,222
Khyber Pakhtunkhwa	154	3,949
Balochistan	94	6,807
FATA	88	3,144
G-B Regions	20	1,661
AJ&K	40	1,387
Sub-Total	428	25,844
Monitoring of Project under the Plan	-	527
Total	428	26,371

Table 23: Cost Estimates for Hill Torrent Management across Provinces and Federal Agencies

Note: List of schemes proposed across the hill torrents at this stage is not available. The list would be final when feasibility or detailed design studies are carried out by Provinces and FLAs.

5.4.4 Feasibility and Detailed Design Studies of Barrages and Hydraulic Structures

Problem

Barrages/hydraulic structures have a pivotal role in providing sustained irrigation supplies to millions of acres of fertile lands in the country. Several barrages are suffering from aging, hydraulic, structural and sedimentation/retrogression problems. Some barrages and headworks are endangered by multiple serious problems, threatening their overall integrity/stability.

In monsoon season, when maximum rainfall occurs and snow melts from the glaciers, it causes the maximum flow in rivers, when these flows reach to exceptionally high level, embankments have to be breached to escape the excess water, resulting in damage to standing crops, loss of human and animal life, destruction of properties, dislocation of communication and unimaginable suffering of people which cannot be measured in terms of money.

With the passage of time the operation of breaching section of the barrage needs revision because the environmental/social setup has changed from that of the time of construction of the barrages. Now, population density has been increased significantly in the vicinity of barrages and the area previously meant for carrying the waters of breaching sections have been intercepted by establishing dwelling areas and ploughing the same land for agricultural purposes.

Solution

Under the circumstances, the other engineering options are required to be adopted to avoid the operation of breaching sections for the safety of the dwelling areas and agricultural lands. Therefore an amount of Rs. 1,500 million is proposed for studies and detailed design of the following barrages, syphons, hydraulic structures and bridges, as given in Table 24.

Sr. No	Name of Barrage/Syphon	Sr. No	Name of Bridge
1	Islam Barrage	1	Old & New Jhelum Road and Railway Bridges
2	Marala Barrage	2	Khushab Bridge
3	Sidhnai Barrage	3	Alexandra & Bridges (Roads/Railway)
4	Rasul Barrage	4	Chiniot Bridge
5	Sukkur Barrage	5	Rivaz Road Bridge
6	Kotri Barrage	6	Muhammad Wala Bridge
7	Qadirabad Barrage	7	Old & New Shahdara Road and Railway Bridges

Sr. No	Name of Barrage/Syphon	Sr. No	Name of Bridge
8	Taunsa Barrage	8	Lahore Bypass Bridge
9	Mailsi Syphon	9	Larkana-Khairpur Road Bridge
10	Ravi Syphon	10	Dadu-Moro Road Bridge

5.4.5 Coastal Flood Protection Works

Coastal Problem 1: Flood Inundation

Coastal flooding occurs when normally dry, low-lying land is flooded by sea water or when the coast is flooded by a surge in the sea or severe storm. The storm wind pushes the water up and creates high waves like recent Phet, BOB 03, BOB 06, Onil and Yemin storms along coastal belts of Pakistan.

<u>Solution</u>

Detail engineering studies for protection of populated coastal areas of Sindh and Balochistan are recommended which will focus on wave height, storm severity and inundation type & extents. Keeping in view the severity and frequency of coastal flooding extents, protection structure should be designed. An estimated cost of Rs. 1,622 million has been recommended for the costal flood studies and flood protection works.

Coastal Problem 2: Releases to check seawater intrusion d/s Kotri

In final report for review of studies in water escapages below Kotri Barrage, International Panel of Experts (IPOE) has recommended that 5,000 cusecs or 3.6 MAF of water annually will be required to flow below Kotri Barrage to stop seawater intrusion. The recommendation would require an additional release from storages of 1.26 MAF to 2.20 MAF, depending on the weather, during the low flow months of September to middle of June.

Solution:

This would require additional storage capacity to prevent reduction in water availability for irrigation use. This means that unless additional storage capacity is made available, the required release below Kotri cannot be made. Thus, it seems necessary to build a new storage as it would not only resolve the problem of power shortage in the country but water availability during low flow season.

5.4.6 Measures for GLOFs & Land Sliding in Hilly Areas

Problem

Glacier Lake Outburst Flood (GLOF) is the flood due to sudden release of water stored either within a glacier or dammed by a glacier. Gilgit-Baltistan area is the most vulnerable area for such type of floods. Similarly, landslides are mostly caused due to heavy rains on loose hilly soils in northern parts of Punjab, Khyber Pakhtunkhwa, Gilgit-Baltistan, FATA and Azad Jammu and Kashmir. Thousands of people have died so far besides damages to the property and infrastructure.

Solution

For the purpose to study and identify the vulnerable areas for GLOF and landslides and suggest preventive and protective measures, a lump sum amount of Rs. 1,000 million has been provided in NFPP-IV for Kotli, Swat, Dir, Kohistan, Chitral, Hattian, DG Khan, Murree, Ziarat, Harnai, Zhob, some areas of Sindh Province and all districts of Gilgit-Baltistan & FATA.

5.4.7 Remodeling and Proper Maintenance of Drainage System in Lower Indus

Problem

Due to an inadequate drainage network and the flat topography in lower Indus, flooding of areas in period 2010 – 2012 has caused severe damage. There is a pressing need to rehabilitate the existing Left Bank Outfall Drain (LBOD) drainage infrastructure and to expand the drainage area from existing 4 districts to 15 districts by reviving the natural drainage system (dhoros) and constructing new surface storm water drains.

Solution

Recent detailed study on drainage system in Lower Indus has identified various projects which include i) rehabilitation of LBOD, ii) revival of natural waterways and storm drains, iii) mangrove plantation in coastal areas, iv) rehabilitation of Deh Akro II and Chotiari wetlands, and v) forest plantation using drainage water (pilot). Therefore for the purpose of channelization, remodeling and proper maintenance of drainage system, an amount of Rs. 9,763 million is proposed in NFPP-IV for rehabilitation of drainage Infrastructure.

5.4.8 Master Planning, Feasibility Studies, Detailed Designing and Implementation, Including Physical Model Study of All Major Rivers and Railway Bridges

Problem

Flood problems in Indus River and its major tributaries differ from one area to another depending on physiographic, morphologic, hydraulic and hydrologic conditions. Comprehensive systems of flood protection embankments have been constructed to reduce the extent of flooding and minimize flood damages. However, recent flood events from 2010 to 2014 caused wide spread damages, although huge amount has been spent on flood sector projects during last four decades. These damages are due to encroachments in the floodplain areas, unplanned breaching, reduced flood passage capacity of structures, changes in the river morphology, river bed aggradations, etc.

<u>Solution</u>

In NFPP-IV, various studies have been proposed for this purpose as follows;

- A total amount of Rs. 3,000 million has been allocated for Master Planning/Feasibility Studies/Detailed Design Studies for PIDs, FLAs, etc. as given in Table 19.
- A total amount of Rs. 200 million has been allocated for physical model study of selected major rivers reaches as follows;
 - i) Indus River: Jinnah-Chashma-DI Khan-Taunsa-Ghazi Ghat Bridge-Guddu-Sukkur-Dadu Moro Bridge-Kotri-Sea,
 - ii) Jhelum River: Rasul-Khushab-Trimmu,
 - iii) Chenab River: Qadirabad-Chiniot Bridge-Trimmu-Shershah Bridge-Panjnad,
 - iv) Kabul River: Warsak-M-1 Bridge-Nowshera Road Bridge-upto Attock.
- An amount of Rs. 50 million has been allocated for physical model study of nine (9) Railways Bridges on the Indus River (Attock, Ayub & Kotri), Jhelum River (Jhelum), Chenab River (Wazirabad, Shershah & Rivaz) and Ravi River (Shahdara & Abdul Hakeem), respectively.
- An amount of Rs. 400 million has been allocated for improvements of existing flood protection & guide bunds/works both sides of Railways Track and Bridges.

5.4.9 Flood Mitigation, Channelization and Execution of the Lai Nullah Project

Floods in the Lai Nullah Basin occur during the monsoon season (July to September). The nullah has an incised channel which overflows its banks during large floods, causing damage to human life and property. Under the pressure of rapidly expanding population,

new abadies sprang up not only in low lying areas, but at places structures were built on the banks and berms of the nullah itself which has reduced its conveyance capacity. The situation poses a permanent danger of flooding to Rawalpindi and Islamabad. It is recommended that a permanent solution of the problem must be evolved as early as possible. Keeping in view the severity of matter, flood management/channelization for Lai Nullah is proposed in NFPP-IV, which has a cost of about Rs. 16,000 million that covers flood management component only.

5.4.10 Study to be conducted for improving the Existing Strom Drainage System of Urban Areas (Major Cities)

Problem

Besides spills from the river, heavy monsoonal rainfall within the cities and towns causes urban flooding. The inundation period is extended when there is poor drainage system within the cities and towns. Urban floods are being experienced in Pakistan especially during Monsoon seasons - cities having high population density like Karachi, Lahore, Faisalabad, Multan, Hyderabad, etc., with unplanned, clogged, encroached and old undersized drainage systems which has not been rehabilitated/remodeled proportional to population growth.

The examples of urban flooding during recent years are the floods in year 2003 in Karachi. Thatta etc., year 2007 in Khyber Pakhtunkhwa, Sindh and coastal Balochistan, year 2010 in many cities and towns all over Pakistan, year 2011 in Sindh Province and year 2012 in Sindh (Districts Kashmore, Jacobabad & Shikarpur) and few cities in Balochistan.

Solution

Studies are required to identify the specific drainage problem for each of those cities and towns where it is more severe. Twenty (20) cities/towns have been identified which are included in NFPP-IV for the identification of specific drainage problems and suggest solution as follows;

- i. Punjab: Lahore, Rawalpindi, Multan, Faisalabad, Sialkot, Dera Ghazi Khan and Muzaffargarh,
- ii. Sindh: Karachi, Hyderabad, Sukkur, Thatta, Jacobabad, Kashmor and Shikarpur,
- iii. Khyber Pakhtunkhwa: Peshawar and Dera Ismail Khan, and
- iv. Balochistan: Quetta, Sibi and Dera Allah Yar Khan

A lump sum amount of Rs. 1,000 million has been allocated in NFPP-IV for these studies.

5.4.11 Provision of Annual Funds under Provincial ADPs for Flood Fighting Activities during Flood Season and procurement & repair of Flood Fighting Equipment/ Machinery under PID

Problem

Irrigation Departments of all the provinces and federal agencies have been facing financial hardships for the execution of flood management projects. The concerned departments face lack of flood fighting equipment. It has been observed that the equipment used for flood fighting by concerned departments is old and needs improvements.

<u>Solution</u>

Provision of Rs. 5,000 millions, under Provincial ADP for procurement & repair of flood fighting equipment & machinery and for flood fighting activities during flood season (June-September each year for the next ten (10) years) is proposed under NFPP-IV.

5.4.12 Up-gradation & Expansion in the Existing Flood Forecasting & Warning System of Pakistan Meteorological Department

Problem 1

An accurate early warning of the flood increases the reaction time for evacuation of population and adopting precautions against floods. Besides various components involved in flood forecasting, Radar play an important role in detecting and quantifying storm events over catchments that can be used to increase lead time for flood forecast. Pakistan Meteorological Department has proposed to install five new Quantitative Precipitation Measurement Radar (QPM Radar) at Gawadar (Balochistan), Cherat & Chitral (KP), D. G. Khan (Punjab) and Gilgit (GB areas), where no Radar coverage is available. Consultants also proposed four new locations for installation of new Radars at Quetta (Balochistan), Nawabshah/Thatta (Sindh), Hangu (FATA) and Bannu (KP).

PMD has seven Radars installed with different specifications at various places: Islamabad, Lahore, Sialkot, Mangla, Karachi, D.I. Khan and R.Y. Khan. Most of these Radars have been installed 15 to 20 years ago. Similarly due to developments in flood forecasting models, Radar grid data has become an important aspect for their reliability. Therefore, it is essential to up- grade these seven Radars on priority basis. Upgradation of existing Radars has been proposed in NFPP-IV beside installation of new Radars at new locations.

In order to enhance density of meteorological network for accurate estimates of rainfall over catchments, there is a need to install 27 telemetric rain gauge stations (12 stations in KP and 15 stations in Balochistan). Furthermore, for effective data and information collection and dissemination there is a need to establish four flood early warning centers at the following locations:

- 1. Flood Early Warning Center for Gilgit-Baltistan Areas at Gilgit.
- 2. Flood Early Warning Center for Kabul River in KP.
- 3. Flood Early Warning Center for D.G. Khan Hill Torrents.
- 4. Flood Early Warning Center at Quetta for Balochistan.

Similarly PMD proposed 39 Nos. Radio Sounding Stations for acquiring upper air data, which is very important for forecasting purposes.

Solution

A cost allocation of Rs. 4,205 million has been made in NFPP-IV for installation of new Radars, up gradation of existing Radars, installation of new meteorological stations and establishment of flood early warning centers.

Problem 2

Investments on development and implementation of hydrological models through flood forecasting systems have been carried out in past. The performance of hydrological models depends on quality of temporal and spatial hydro-meteorological inputs. Timely and accurate inputs to hydrological models would result in quality forecast with a reasonable lead time. A major input to hydrological models is the forecasted rainfall over catchments above rimstations (usually known as Quantitative Precipitation Forecast (QPF)). This input is primarily a meteorological input which requires an expert knowledge of meteorological phenomena and updated real-time information on meteorological variables (wind directions, atmospheric pressures, relative humidity, temperatures, etc.).

With advancement in remote sensing technology, certain meteorological variables are now available for next 7 days in grid format through models like Global Forecasting System (GFS). Use of GFS models requires certain calibration to enhance degree of confidence in predicting QPF.

Further, up-gradation of FEWS and technical support with respect to;

- i) Inclusion of catchment area upstream of Tarbela dam as hydrological and hydraulics models.
- ii) Existing geometry of Indus river and its major tributaries.
- iii) Addressing the constraints and operational problems of PMD is required on immediate basis.

<u>Solution</u>

An amount of Rs.300 million has been allocated for specific meteorological studies to estimate accurate and reliable QPF through optimized use of GFS models. The specified cost also includes up-gradation of FEWS and technical support and testing during real time operation.

5.4.13 Up-gradation, Installation and Expansion in the Existing System of Water and Power Development Authority

Problem

Water and Power Development Authority has vast telemetric and gauging network throughout Pakistan that monitors overall water availability from Glaciers and rivers. WAPDA gauging network also plays an important role in transmitting timely flood related data needed for reservoir operation and flood forecasting. There is an immense need to enhance existing flood telemetric network, snow gauging stations, Surface Water Hydrology (SWH) network and High Frequency (HF) radio network.

<u>Solution</u>

An estimated cost of Rs. 2,297 million has been proposed in NFPP-IV for following tasks;

- 1. Improving present and expansion of Flood Telemetric Network,
- 2. Expansion, strengthening and densification on snow gauging stations.
- 3. Improvement and strengthening of the existing SWH network.
- 4. Development of GMRC system
- 5. Improvements on existing and additional HF Radios networks.
- 6. Feasibility Study Chiniot Dam on Chenab River near Chiniot City.

5.4.14 Study to be conducted for Removal of Encroachments from High Risk Areas on Major River

Problem 199

Encroachments within river corridors and floodplains result in flood damages. Due to increasing population density, development and settlements along floodplains has increased across Indus river and its major tributaries. An effective way of monitoring and removing of such encroachments is the implementation of "River Act" which has been developed under current studies. Implementation of River Act requires accurate location and layout of encroachments on floodplain maps and must be treated as a continuous updating activity.

<u>Solution</u>

Demarcation of encroachments on floodplain maps requires accurate information of land-use and river geometry. Comprehensive efforts have been made in current studies in development of floodplain and flood risk maps along Indus River and its major tributaries. For future updating of existing floodplain maps and river geometry details, cost of specific studies has been allocated in NFPP-IV. These studies require updated and accurate floodplain information. LiDAR¹⁰ is a remote sensing technology that uses ultraviolet, visible

¹⁰Acronyms of Laser Detection and Ranging.

or near infrared light to image objects. For assessment of location and layout of existing encroachments in complete river corridor an amount of Rs. 750 million is allocated in NFPP-IV, which includes floodplain mapping studies and procurement of LiDARs.

5.4.15 Development of Watershed Management in the uplands of Major Rivers and Hill Torrents Areas

Problem

Watershed management in flood producing catchments is a key intervention through which flood intensity and magnitude can be reduced. Three major activities in watershed management are as follows;

- 1. Protecting and maintaining permanent vegetation cover in forest, range and wild lands.
- 2. Modifying agricultural practices to control soil erosion and runoff.
- 3. Stream training and check dams.

Solution

Seven watershed regions have been identified in Pakistan¹¹. In these regions following areas are proposed for development of watershed management under NFPP-IV:

Region

- i. The Northern Mountain Region
- ii. The uplands of Northern Punjab
- iii. Western Mountain Region
- iv. The South-Western Balochistan Plateau
- v. The Coastal Zone
- vi. The Indus plains
- vii. Gilgit-Baltistan Area

Proposed Watershed area

Swat Basin Hazara, Haro & Soan Rivers Gomal, Zhob, Kaha and various hill torrents Nari Basin Hub Basin Gaj Nai Basin Chilas

To achieve the above mentioned objectives/operations for development of watershed management, the first step is the identification of appropriate area for watershed management and selection of suitable watershed management measures for that area. An amount of Rs. 4,500 million is allocated in NFPP-IV for studies and implementation of watershed management plans.

5.4.16 Wetland Sites Recommended by RAMSAR¹² Advisory Mission

Problem

Wetlands along floodplains have potential to mitigate flood by absorbing flood volumes. For management and restoration of wetlands and the use of floodplain wetlands for mitigating the severe impacts from floods Ramsar sites have been identified in Pakistan by experts. The potential wetland sites, recommended to be investigated on priority basis for their impact on flood mitigation are as follows;

- i. Taunsa Barrage Ramsar Site
- ii. Indus Dolphin Reserve Ramsar Site
- iii. Patisar lake at Lal Suhanra National Park
- iv. Chotiari Reservoir

¹¹Watershed Management in Pakistan by Dr. Masood A. A. Quraishi

¹²The Convention on Wetlands of International Importance, called the Ramsar Convention, is the intergovernmental treaty that provides the framework for the conservation and wise use of wetlands and their resources.(http://www.ramsar.org/about-theramsar-convention)

<u>Solution</u>

It is recommended to investigate the above mentioned four (4) potential wetland sites for diverting and using effectively the flood water to these wetland areas for development of forestry, wildlife and other purposes for the benefit of stakeholders and locals and study the flood mitigation impact thereafter and initial environmental impacts. An amount of Rs. 30 million is allocated in NFPP-IV for above mentioned study.

5.4.17 Disaster Management Activities by NDMA including Rescue and Relief

Problem

National Disaster Management Authority, is the lead agency at the Federal level to deal with whole spectrum of Disaster Management Activities¹³. Rescue and relief operations during floods is an important part of overall flood mitigation activities and important component of integrated flood management. During flood situations, NDMA coordinates with provinces through PDMAs to facilitate rescue and relief operations. Pakistan Army in coordination with PDMAs and PIDs plays lead role in providing rescue and relief operations through its equipment's and resources.

<u>Solution</u>

For enhancing the capacity of Government Agencies responsible for disaster management, rescue and relief operation by Pakistan Army and preparation of disaster management plans at various levels Rs. 6,500 million is allocated in NFPP-IV.

5.4.18 Capacity Building and Staff Training of Institutions

Problem

The recent major floods have exposed all aspects of flood management in Pakistan. From flood protection bunds to decision making at the departmental level, investigations show flaws and weaknesses. Non-structural measures are an integral part of flood management policy. We cannot reduce the probability of flood completely, but what we can do through proper planning, timely decisions and policy to avert the catastrophic effects of floods. The essence of a best plan is effective coordination between concerned departments right down to the community level. For minimizing the losses due to flood, the awareness of people residing in the flood prone areas, the coordination among the flood management related organizations at Federal, Provincial, District/Local Government level play a vital role.

Solution

The capacity building and training of staff of flood management related organizations at Federal, Provincial, District/Local Government level is necessary in the light of most modern/current practices being adopted all over the world. To achieve this, an amount of Rs 1,380 million is allocated in NFPP-IV for capacity building/staff training of institutions dealing with flood management in country. The sectors/departments proposed for the capacity building in NFPP-IV is Provincial Irrigation Departments (Punjab, Sindh, Khyber Pakhtunkhwa and Balochistan), Federal Agencies (Gilgit-Baltistan Area, FATA, AJ&K), Federal Organizations (FFC, WAPDA, PMD, PCIW) are included. In addition to this improvement and strengthening of Hydraulic Research Stations at Hyderabad & Gujranwala (Nandipur) and training for computer staffs (Provincial Irrigation Department Balochistan) and awareness campaign/workshops at different cities in the various locations of country for educating the people residing in flood prone areas are also included. The breakup of proposed amount is given in Table 25.

¹³http://www.ndma.gov.pk/new/aboutus/aboutus.php

Sr. No.	Institution Name	Estimated Cost (Rs in Million)
A - Provi	incial Irrigation Departments	
1	Punjab	150
2	Sindh & SIDA	150
3	Khyber Pakhtunkhwa	100
4	Balochistan	100
B - Feder	al Agencies/Organizations	
1	FFC	100
2	WAPDA	100
3	PMD	100
4	PCIW	50
5	Gilgit-Baltistan Area	50
6	FATA	50
7	AJ&K	50
C - Misce	Ilaneous Works	
1	Improvement and Strengthening of Hydraulic Research Stations at Hyderabad (SID) and Gujranwala (PID).	300
2	Training for Computer Staffs (PIB).	50
3	Flood Related Workshops at Various Cities of Pakistan.	30
	Total	1,380

Table 25: Capacity Building under Proposed NFPP-IV (2015-16 TO 2024-25)

5.4.19 Drought Management with Floods

Problem 199

Sindh province is facing drought conditions frequently from last two decades due to various climatological reasons. Particularly, Tharparker area is severely affected by prolonged droughts resulting in deaths of infants and miseries. In order to minimize impacts of prolonged droughts, floods can be efficiently used by diverting excess flows to the areas of drought.

<u>Solution</u>

Drought mitigation through floods requires a comprehensive study based on possibilities of new flow paths/ capacity enhancement and extension of existing canals reaching Tharparker. An amount of 50 million has been proposed for studies on drought mitigation through floods in Sindh. The proposed study will provide recommendations based on techno-economical evaluations.

6 NFPP-IV APPROVAL THROUGH COUNCIL OF COMMON INTERESTS

6.1 Background

An important aspect in development of National Flood Protection Plan-IV is the contribution and consent of all stakeholders, which remained part of development process right from Inception stage of the study in August 2013. The objectives of stakeholder consultation were to share ownership of development phase and ascertain need based priorities in combating flood issues across the country. Several presentations and meetings with the stakeholders were conducted to share findings and recommendations of the plan along with critical issues which needed to be addressed in implementation phase of NFPP-IV.

After the completion of three previous NFPPs, FFC planned to prepare fourth NFPP for next ten years with the help of Provinces and Federal Line Agencies (FLAs). Thus, the major part

of the study was to prepare comprehensive investment schedule for flood management across the country and prioritize projects/schemes proposed by the Provinces and FLAs to be implemented for the next ten (10) years i.e., 2015-16 to 2024-25. The estimated cost of the Plan with category wise breakdown into structural and non-structural measures was worked out as;

١.	Structural Measures	Rs. 157,649 Million
II.	Non-Structural Measures	Rs. 20,012Million
	Total	<u>Rs. 177,661Million</u>

Category and priority wise investment Plan for the above mentioned amount is presented in previous Section 5.4, and given in Table 17 and Table 18, respectively. The same was presented at CCI forum whose details are provided in following section.

6.2 CCI Meetings and Decisions/Recommendations

Keeping in view socio economic importance of NFPP-IV and its linkage with other Ministries/Divisions, Provinces and Federal Line Agencies, Ministry of Water & Power submitted the Plan to CCI for its approval and decision on financing modalities.

First Meeting of CCI on NFPP-IV Held on February 29, 2016

NFPP-IV was presented in the 28th meeting of Council of Common Interests (CCI) held on February 29, 2016, wherein following decision was taken;

"The CCI decided that the Minister for the Climate Change and Minister for Water & Power in collaboration with all Provincial Chief Ministers shall workout a comprehensive National Flood Protection Plan and present the same in the next meeting of the CCI scheduled to be held on March 25, 2016".

In pursuance to the decision taken in 28th meeting of CCI, another follow up meeting was held on March 17, 2016 in Ministry of Water & Power, Islamabad, which was attended by Minister for Water & Power, Minister for Climate Change, Chief Minister Sindh, Additional Chief Secretary (Dev) Government of Balochistan, Secretary Irrigation Punjab, Secretary Irrigation Khyber Pakhtunkhwa and senior officials from Provincial and Federal Government.

Detailed presentation on NFPP-IV was made to the forum highlighting integrated flood management approach to be implemented in next ten years to handle flood issues across Pakistan. Province/area wise problems and solutions were presented along with estimated figures of short, medium and long-term investments. Province/area wise distribution of investments with financing resources were also discussed.

The forum agreed with proposed investments subject to following recommendations to be included in NFPP-IV;

- A Steering Committee will be established to oversee and monitor implementation of the Plan and provide policy guidelines;
- Third party verification will be carried out for all the works in order to ensure transparency in implementation;
- A study will be undertaken to determine suitable interventions for drought management; and
- Entire cost of the plan may be borne by the Federal Government-CCI to decide about the funding mechanism.

Second Meeting of CCI on NFPP-IV Held on March 25, 2016

With inclusion of above mentioned recommendations in NFPP-IV, the flood protection plan was presented again in 29th meeting of CCI held on March 25, 2016. The Honorable Chief Minister Sindh highlighted reservations on proposed construction of reservoirs downstream of Tarbela Dam. Whereas, Honorable Chief Minister, Khyber Pakhtunkhwa highlighted the need for another round of consultation with provinces to prioritize and finalize costs of flood protection schemes. Furthermore, it was discussed in detail and endorsed by all provinces that the financing for implementation phase of NFPP-IV shall be the responsibility of Federal Government (as per previous practice in implementation of NFPP-I, II and III).

Another aspect discussed in the same meeting was release of funds through Normal/ Emergent Flood Program for Sindh Province. It was highlighted that more than 30 schemes related to flood protection were still awaited for implementation.

In order to address the above mentioned reservations by the provinces, the Honorable Prime Minster of Pakistan decided that the Committee established in 28th meeting of CCI should continue consultative process for another month and include the suggestions of the Provincial Governments in the Plan after removing their concerns and keep CCI updated with the process.

Although the role of reservoirs in mitigation of floods is accepted widely across the globe, yet to ensure stakeholder's consent over implementation of NFPP-IV, the name of Kalabagh Dam was removed from the document with the need for consensus among provinces before construction of reservoirs downstream of Tarbela Dam. The revised NFPP-IV was circulated among all stakeholders after removal of name of Kalabagh Dam on 26th April 2016.

To proceed with approval process of NFPP-IV, a meeting was held at Ministry of Water & Power, Islamabad on May 4, 2016 attended by Chief Minister Khyber Pakhtunkhwa, Chief Minister Balochistan, Minister for Climate Change, Irrigation Minister Punjab, Chief Secretary Balochistan and high Officials under chairmanship of Honorable Federal Minister for Water and Power to review suggestions of the provincial governments. During the meeting, it was decided that a team comprising of members from Ministry of Water and Power, Federal Flood Commission and NESPAK will visit provincial capitals to explore the possibilities of incorporating the schemes highlighted by the provinces as essential, in addition to those already included in the draft NFPP-IV. The team members who visited provincial capitals are as follows;

- Joint Secretary (Water), Ministry of Water & Power
- Chief Engineer (Floods), Federal Flood Commission
- Acting Team Leader, WCAP
- Team Leader, NFPP-IV, NESPAK
- Team Leader, Task-A of NFPP-IV, NESPAK

6.3 Compliance of CCI Recommendations

Above mentioned team members visited the concerned officials at Quetta, Peshawar, Karachi and Lahore on May 9 &10, May 25, May 31 and June 3, 2016, respectively. During these visits, additional flood protection (FP) schemes were proposed by all provinces to be included in NFPP-IV. The additional cost of schemes during visits to provinces plus PMD & NDMA was worked out as Rs. 154,585 million as shown in Table 26 (col.4), which is over and above the original estimated cost of the Plan i.e., Rs. 177,661 million Table 26 (col. 3). The proposed total cost of NFPP-IV with inclusion of additional requirements may become Rs. 332,246 million as shown in Table 26 (col.5).

(Million Rupees)

		Structural	& Non-Structural Me	easures
Sr. No.	Departments/FLAs	NFPP-IV Cost Prior To CCI Meeting*	Additional Costs Required by Provinces	Desired Total Cost After CCI Meeting
1	2	3	4	5
1	Balochistan Irrigation Department	27,275	5,766	33,041
2	Khyber Pakhtunkhwa Irrigation Department	25,849	70,916	96,765
3	Sindh Irrigation Department	35,859	3,302	39,161
4	Punjab Irrigation Department	47,807	53,286	101,093
F	NDMA	6,500	11,820	18,320
5	PMD	4,505	9,495	14,000
6	Federal Line Agencies (FLAs)	29,866	-	29,866
	TOTAL	177,661	154,585	332,246

Table 26: Original Proposed Cost of NFPP-IV vs Total Demand After CCI Meeting

* Details are given in Table 17

Details of consultative meetings with provinces are given below.

6.3.1 Consultative Meeting with Balochistan Province

In pursuance to CCI decision taken in its meeting held on March 25, 2016, a team comprising of the representatives of Ministry of Water and Power, Federal Flood Commission and NESPAK visited Quetta on May 9 & 10, 2016 to consult the provincial stakeholders viz Balochistan Irrigation Department, Public Health Engineering Department, PDMA etc.

After the detailed discussion, the Secretary Irrigation Government of Balochistan desired to revise previously worked out amount of Rs. 27,275 million to Rs. 33,041 million due to additional 134 FP Schemes at a cost of Rs. 5,766 million, as shown in Table 26 (col.4). The reason attributed for addition of 134 FP schemes was the security issue due to which identification of these additional schemes could not be carried out in earlier phase. These schemes fall in Quetta, Khuzdar/Awaran, Kech/Turbat, Kalat, Kharan/Washuk, Panjgur, Pishin and Harnai districts. The names of schemes with cost details are given in Annex-2.

6.3.2 Consultative Meeting with Khyber Pakhtunkhwa Province

A visit to Peshawar was carried out on May 25, 2016 and meeting was held with following officers;

- Secretary, Irrigation Department, Government of Khyber Pakhtunkhwa
- Chief Engineers North & South, Irrigation Department KP
- Superintending Engineers, Circle(s) Irrigation Department KP

In the meeting, it was desired by Secretary Irrigation, Government of Khyber Pakhtunkhwa to revise previously worked out amount of Rs. 25,849 million to Rs. 96,765 million (Table 26) due to addition of a number of FP schemes. The reason of this increase in amount of Rs. 70,916 million as shown in Table 26 (col. 4) attributed to additional FP schemes was the need of full protection of settlements on both sides of the rivers and hill torrents, which were affected during 2010 flood. Irrigation Circle-wise details are given in Annex-2. Furthermore, it

was desired that 60% of the total proposed amount of Rs 96,765 million shall be allocated on priority basis in initial phase of NFPP-IV implementation.

6.3.3 Consultative Meeting with Sindh Province

A meeting was held in Sindh Irrigation Secretariat, Karachi on May 31, 2016 attended by following officers;

- Secretary, Irrigation Department, Government of Sindh
- Additional Secretary, Irrigation Department, Government of Sindh
- Chief Engineer, Sukkur Barrage, Sindh Irrigation Department

Sindh Government desired that the already worked out estimate for FP schemes/works and hill torrents protection should be merged and their additional schemes/works (14 numbers) with a cost of Rs. 3,302 million as shown in Table 26 (col 4) shall be included in same estimated plan. In addition, it was desired to replace certain number of schemes with the new ones, because some of the schemes communicated earlier for inclusion in NFPP-IV were already taken up by the department. Reach wise details are given in Annex-2.

6.3.4 Consultative Meeting with Punjab Province

A meeting was held in Punjab Irrigation Secretariat, Lahore on June 3, 2016 attended by following officers;

- Secretary, Irrigation Department, Government of the Punjab
- Additional Secretary (Tech), Government of the Punjab
- Deputy Secretary (Dev), Punjab Irrigation Department
- Chief Engineers Irrigation D&F Zone, Lahore Zone and DG Khan Zone
- Superintending Engineer, Development Circle Punjab, Sargodha

During the discussion with Irrigation Department of Punjab, they proposed additional flood works/management of hill torrents under NFPP-IV with cost of Rs. 62,000 million, as shown in Annex-2. It is to be noted that amount of Rs. 8,714 million out of Rs. 62,000 million was already included in previously worked out amount of Rs. 47,807 million as shown in Table 26, therefore the additional amount of Rs. 53,286 (62,000 - 8,715) million was proposed by Punjab Province in actual. The same amount is shown in Table 26 (col.4).

6.3.5 NDMA and PMD Additional Suggestions

During the process of consultations with the provinces, the Consultants received a letter from NDMA through FFC, Islamabad, as shown in Annex-2. In the letter, they have desired that their budget provision should be enhanced from Rs. 6,500 million to Rs. 18,320 million as shown in Table 26.

NDMA also wanted that amount for PMD should also be increased from Rs. 4,505 million to Rs. 14,000 million as shown in Table 26. NDMA desired that PMD has to be modernized in next six years at all cost.

6.4 Recommendation from Ministry of Water and Power

A meeting was held on February 10, 2017 at Ministry of Water and Power, Islamabad chaired by Minister of Water and Power to finalize various aspects of NFPP-IV in view of CCI recommendations. Following decisions were made in the said meeting;

1. The original investment Plan of Rs. 177.661 billion may be submitted to CCI and considered as Phase-I of NFPP-IV to be implemented in first five (5) years.

- 2. After financial close of first phase of NFPP-IV (Rs. 177.661 billion), the additional demand of Rs. 154.585 billion would be taken up as Phase-II of NFPP-IV to be implemented in next 5 years after financing of these projects through Consultants and Technical teams of Provincial governments.
- 3. The issue of financing of NFPP-IV would be deliberated and decided by the CCI.

In pursuance of above decisions, 10-years investment plan of NFPP-IV has been phased out in two periods, i.e., Phase-I will be implemented in first 5 years and Phase-II will be implemented in remaining 5 years. Accordingly, costs allocations among Federal Ministries/ Agencies & Provincial Departments elaborated in Table 17 have been modified. The revised allocations of costs in view of two phases plan implementation are provided as Table 27 with following modifications;

Plan is divided into two phases as below;

-	Phase-I of NFPP-IV: 1st Five Years Plan Period	= Rs. 177,661 million
-	Phase-II of NFPP-IV: 2nd Five Years Plan Period	= Rs. 154,585 million
-	Total cost of NFPP-IV (Phase-I & Phase-II)	= Rs. 332,246 million

Similarly, yearly allocations of costs among various structural and non-structural measures elaborated in Table 18 have also been modified. The revised allocations of costs in view of two phases plan implementation are provided in Table 28 with following modifications;

- Investment amount has been distributed in two Phases, i.e., Phase-I and Phase-II.
- Distribution of Phase-II costs (for additional proposed flood protection works) have been proposed by Consultants as 30%, 25%, 20%, 15% and 10% for the years 6, 7, 8, 9 & 10, respectively (see Annex-2 for details).
- Distribution of additional costs for Flood Management of Hill Torrents Works in Phase-II have been carried out equally at 20% per year (Provided by KPK & Punjab, Ref Annex-2).

Table 27: Revised Investment Schedule for NFPP-IV (10 Year Plan)

	Democratic statistics in New Ten Vers						Proposed	Investme	ents				
Sr.		Estimated			Federa	I Ministries/A	gencies			Provincial Departments			
No.	Proposed Interventions in Next Ten Years	Cost (Rs. in			Estimate	Estimated Cost (Rs. in Million)							
		Million)	FFC	NDMA	CCD	Pakistan Railways	Gilgit - Baltistan	FATA	AJ&K	Punjab	Sindh	Khyber Pakhtunkhwa	Balochistan
I	Structural Measures												
1.	Construction of Proposed Flood Protection Works.	194,687	2,571	-	-	-	1,893	3,036	3,490	48,843	24,226	87,516	23,112
2.	Flood Management Structures Across Hill Torrents and Flood Generating Nullahs.	56,697	527	-	-	-	1,661	3,144	1,387	34,000	2,222	6,949	6,807
3.	Feasibility & Detailed Design Studies of Barrages and Hydraulic Structures.	1,500	1,500	-	-	-	-	-	-	-	-	-	-
4.	Master Planning, Feasibility Studies, and Detailed Designing Studies.	3,000	3,000	-	-	-	-	-	-	-	-	-	-
5.	Physical Hydraulic Model Study for Major Railway Bridges and Improvements of Existing Flood Protection Facilities of Pakistan Railway.	450	20	-	-	430	-	-	-	-	-	-	-
6.	Physical Hydraulic Model Study for Selected Reaches of Major Rivers.	200	200	-	-	-	-	-	-	-	-	-	-
7.	Measures for GLOFs & Land Sliding in Hilly Areas.	1,000	-	-	-	-	350	100	200	100	-	150	100
8.	Remodeling & Proper Maintenance of Drainage System.	9,763	-	-	-	-	-	-	-	-	9,763	-	-
9.	Coastal Flood Protection Works.	1,622	-	-	-	-	-	-	-	-	800	-	822
10.	Flood Mitigation, Channelization and Execution of the Lai Nullah Project (Only Flood Component).	16,000	-	-	-	-	-	-	-	16,000	-	-	-
11.	Studies for Proper Town Planning in Future and Improving the Existing Storm Drainage System of Urban Areas.	1,000	-	-	-	-	-	-	-	350	350	150	150
12.	Provision of Annual Funds under Provincial ADPs for Flood Fighting Activities during Flood Season and Procurement & Repair of Flood Fighting Equipment & Machinery under PIDs.	5,000	-	-	-	-	200	200	200	1,100	1,100	1,100	1,100
	Sub-Total (I)	290,919	7,818	0	0	430	4,104	6,480	5,277	100,393	38,461	95,865	32,091

							Proposed	Investme	ents				
Sr.	Designed by the second s	Estimated			Federa	Provincial Departments							
No.	Proposed Interventions in Next Ten Years	Cost (Rs. in			Estimate	ed Cost (Rs. i	n Million)				Estimate	d Cost (Rs. in Mil	lion)
		Million)	FFC	NDMA	CCD	Pakistan Railways	Gilgit - Baltistan	FATA	AJ&K	Punjab	Sindh	Khyber Pakhtunkhwa	Balochistan
П	Non-structural Measures												
1.	Up-gradation & Expansion in the Existing Flood Forecasting and Warning System of PMD.	14,000	14,000	-	-	-	-	-	-	-	-	-	-
2.	Up-gradation, Installation and Expansion in the Existing Gauging System of WAPDA.	2,297	2,297	-	-	-	-	-	-	-	-	-	-
3.	Study to be Conducted for Removal of Encroachments in major Rivers & Hill Torrents and Procurement of LiDAR's.	750	750	-	-	-	-	-	-	-	-	-	-
4.	Study and Implementation Cost for Development of Watershed Management in Upper Catchment Areas of Rivers & Hill Torrents.	4,500	-	-	-	-	800	500	800	400	400	800	800
5.	Disaster Management Activities by NDMA, Rescue and Relief.	18,320	-	18,320	-	-	-	-	-	-	-	-	-
6.	Study for Drought Management	50	50	-	-	-	-	-	-	-	-	-	-
7.	Feasibility/Technical Studies for Ramsar Sites.	30	-	-	30	-	-	-	-	-	-	-	-
8.	Capacity Building for All Institutions Dealing with Flood Management in the Country.	1,380	380	-	-	-	50	50	50	300	300	100	150
	Sub-Total (II)	41,327	17,477	18,320	30	0	850	550	850	700	700	900	950
	Total (I+II)	332,246	25,295	18,320	30	430	4,954	7,030	6,127	101,093	39,161	96,765	33,041

Table 28: Revised NFPP-IV Investment plan (Phase-I & Phase-II)

		Fatimated				Ten Yea	ars Plan F	eriod (Rs	in Million)			
Sr. No.	Description	Estimated Cost (Rs.	Year-1	Year-2	Year-3	Year-4	Year- 5	Year-6	Year-7	Year-8	Year-9	Year-10
		Million)		PH	IASE-I				F	PHASE-	I	
I	Structural Measures											
1.	Construction of Proposed Flood Protection Works.	194,687	25,149	33,495	20,687	9,018	3,394	30,883	25,736	20,589	15,442	10,294
2.	Flood Management Structures Across Hill Torrents and Flood Generating Nullahs.	56,697	5,275	9,230	6,065	3,692	2,110	6,065	6,065	6,065	6,065	6,065
3.	Feasibility & Detailed Design Studies of Barrages and Hydraulic Structures.	1,500	900	600	0	0	0					
4.	Master Planning, Feasibility Studies, and Detailed Designing Studies.	3,000	1,000	2,000	0	0	0					
5.	Physical Hydraulic Model Study for Major Railway Bridges and Improvements of Existing Flood Protection Facilities of Pakistan Railway.	450	60	225	165	0	0					
6.	Physical Hydraulic Model Study for Selected Reaches of Major Rivers.	200	120	80	0	0	0					
7.	Measures for GLOFs & Land Sliding in Hilly Areas.	1,000	150	300	330	140	80					
8.	Remodeling & Proper Maintenance of Drainage System.	9,763	4,796	4,655	312	0	0					
9.	Coastal Flood Protection Works.	1,622	114	406	646	406	50					
10.	Flood Mitigation, Channelization and Execution of the Lai Nullah Project (only Flood Component).	16,000	6,000	10,000	0	0	0					
11.	Studies for Proper Town Planning in Future and Improving the Existing Storm Drainage System of Urban Areas.	1,000	100	250	300	200	150					
12.	Provision of Annual Funds under Provincial ADPs for Flood Fighting Activities during Flood Season and Procurement & Repair of Flood Fighting Equipment & Machinery under PIDs.	5,000	500	500	2,250	1,000	750					
	Sub-Total (I)	290,919	44,164	61,741	30,755	14,456	6,534	36,948	31,801	26,654	21,507	16,360

		Estimated				Ten Yea	ars Plan F	Period (Rs	in Million)			
Sr. No.	Description	Cost (Rs.	Year-1	Year-2	Year-3	Year-4	Year- 5	Year-6	Year-7	Year-8	Year-9	Year-10
		Million)		PH	IASE-I				F	PHASE-	11	
II	Non-Structural Measures											
1.	Up-gradation & Expansion in the Existing Flood Forecasting and Warning System of PMD.	14,000	1,025	2,260	820	300	100	4,748	2,374	2,374		
2.	Up-gradation, Installation and Expansion in the Existing Gauging System of WAPDA.	2,297	927	820	420	100	30					
3.	Study to be Conducted for Removal of Encroachments in major Rivers & Hill Torrents and Procurement of LiDARs.	750	405	345	0	0	0					
4.	Study and Implementation Cost for Development of Watershed Management in Upper Catchment Areas of Rivers & Hill Torrents.	4,500	400	1,250	1,950	750	150					
5.	Disaster Management Activities by NDMA, Rescue and Relief.	18,320	1,500	2,350	1,250	800	600	5910	2364	1773	1773	
6.	Study for Drought Management	50	50	0	0	0	0					
7.	Feasibility/Technical Studies for Ramsar Sites.	30	15	15	0	0	0					
8.	Capacity Building for All Institutions Dealing with Flood Management in the Country.	1,380	50	285	490	345	210					
	Sub-Total (II)	41,327	4,372	7,325	4,930	2,295	1,090	10,658	4,738	4,147	1,773	0
	Total (I+II)		48,536	69,066	35,684	16,751	7,624	47,606	36,539	30,801	23,280	16,360
			PHASE-	I Total Co	st = Rs. 1	77,661 Mi	illion	PHA	ASE-II Total	Cost = Rs.	154,585 Mi	llion

6.5 Way Forward

It is worth mentioning that original cost of NFPP-IV amounting to Rs. 177.661 billion was worked out after detailed consultations with all the four Provinces and other Stakeholders; the details of costs may be seen in Table 17. However, pursuant to the decision of 29th meeting of CCI held on March 25, 2016, the aforesaid rounds of further consultations were undertaken in which additional estimate of Rs. 154.585 billion was desired by the provinces, NDMA and PMD to be included into the original estimate of Rs. 177.661 billion, which would result in total cost of the plan to Rs. 332.246 billion.

In a ten year investment plan as prepared earlier (before CCI meeting), exclusively for the flood sector, we understand the challenge of earmarking the funds of Rs. 177.661 billion, which requires about Rs. 18 billion per year. In view of recommendations by Ministry of Water and Power, funds of Rs. 177.661 billion are proposed to be implemented in first 5 years of 10 year plan. This will lead to a financial requirement of 36 billion per year for first 5 year of plan implementation.

The additional costs of Rs. 154.585 billion are also important and therefore, it has been proposed to consider the additional demand raised by the stakeholders, has to be retained in the current plan as Phase-II, which would take effect after successful implementation of Phase-I.

Under existing financial constraints and keeping in view spending capacity of implementing agencies, managing financial resources corresponding to Rs. 332.246 billion @ Rs. 33 billion/year seems too optimistic, yet the investments required in flood sector are utmost important in view of recurrent damages being faced by the nation, each year. For implementation of such a national scale plan, third party verifications through steering committee has been proposed whose role is elaborated in section 7.3.

It may be noted that each year after passing high flood flows, changes in river conditions might occur due to excessive variation in quantum of flow. Some vulnerable points/ schemes indicated in proposed NFPP-IV may become dormant and some other locations may become active due to change in river regime. Therefore, some priority flood works may lose their priority and some new works may crop up which require emergent protection/remedial measures on top priority basis. Therefore, necessary changes in terms of number, parameters/design, location and estimated cost may be needed at later stage. Such issues will be considered in implementation stage of NFPP-IV. Fine tuning of design will also be done, keeping in view the actual site conditions before implementation.

7 CONCLUSIONS AND RECOMMENDATIONS

7.1 Non-Structural Measures

7.1.1 Watershed Management

- i. Establish Watershed Management Departments/Agencies with the relevant provincial Governments like Gilgit-Baltistan, Azad Jammu and Kashmir and Balochistan and strengthen department in KP through necessary legislation.
- ii. Re-forestation, soil conservation and improvement in land use in the watersheds should be promoted.
- iii. Formulate watershed management policy and carry out necessary legislation at national level as well as provincial level and implement forcefully.
- iv. Ensure effective enforcement of the existing laws and regulations on forests use and management and involvement of the communities in the policy making process from

the very outset enables the government to address and arrest sharp forest decline by creating a feeling of sense of ownership and empowerment among communities.

7.1.2 Global Warming and Climate Change

- i. Take measures to control the release of carbon dioxide by vehicles, factories etc., through strict implementation of laws and imposing penalties to prevent the excessive smoke producing vehicles to be on road especially diesel consuming vehicles like buses, truck etc.
- ii. Raise the standard of population living below the line of poverty by proving them electricity and Sui gas so that to avoid burning of wood for cooking of their meals and heating of their livings to fight against cold weather.
- iii. Prevent excessive grazing and deforestation and cutting of trees.

7.1.3 Revision of SOPs for Operation of Major Reservoirs

i. Existing reservoir operational rules (SOPs) for Mangla and Tarbela needs to be further reviewed particularly for Tarbela in the light of 2010 and 2014 floods to ensure efficient control of floods in order to provide maximum relief to downstream areas.

7.1.4 Environmental Management

- i. Environmental problems vary from area to area within the country and even within city as well, thus there is need to investigate them locally.
- ii. Deforestation should be discouraged not only in the uplands of rivers but all over in the country.
- iii. Rules and laws are required to be formulated and implemented at Government level to improve the environmental resilience.
- iv. Awareness and trainings to community to strengthen resilience and education curriculum at university levels should have some space for environmental related issues related to disasters in general and floods in particular.
- v. Institutional framework for environmental issues in country is the need of time, government organizations/institutions at local level should be equipped to deal with environmental degradation caused by adverse impacts of floods, for the purpose Ministry of Climate change and Pakistan Meteorological department should play role for awareness of the environmental degradation to the communities and there is a need to involve all the stakeholders (PIDs, NDMA, PDMA, DCO'S) for better planning and execution of plans made for environmental resilience.

7.1.5 Financial Resource Management

- i. There is need for designing a strategy to ensure the proper utilization of funds, this helps to evade situations in which the funds remain idle or lack of profitable utilization of funds in hand, while availing of funds, it is important to understand the involved cost and risk factors and any sort of wastage of funds needs to be avoided.
- ii. There is need to strengthen the existing accountability laws and ensure implementation forcefully without any of interference, political or otherwise.

iii. Explore all possible means of gathering the financial resources required for flood management and flood relief, some of the possible sources other than federal grants and donations from local and international donors for the financial sustainability of flood management include; Cess on irrigated land in general at the rate of Rs. 1500 per acre should be levied (part of it can be used for flood protection works), Cess on areas / land benefitting from development schemes, Cess on big cities under protection may be a part of utility bills, Cess on commercial activity in the river areas, property tax collected from the flood protected commercial establishments, proceeds of sand excavation leases, proceeds of sale / auction of timber collected from river, licensing / registration fees of commercial activities on river bank areas, licensing / registration fees of navigational activities of rivers, contribution by Provincial and Local Governments; and contributions by high income groups in vulnerable areas.

7.1.6 Flood Forecasting and Warning Systems

- i. Flood Early Warning System (FEWS-Pakistan) needs to be up-graded on immediate basis for inclusion of catchment area upstream of Tarbela dam, updating of existing river and floodplain geometry, study on Radar calibrations, enhancement in reliability of Quantitative Precipitation Forecast through meteorological studies and training of PMD professionals. Reliable and accurate QPF estimate can enhance lead times for forecast of flash floods.
- ii. Expansion and up-gradation of existing gauging network, radars network and telemetry network under PMD and WAPDA is required on priority basis.

7.1.7 Floodplain Policies and Legislation

- i. 'River Act' for the rivers floodplains has been formulated during current NFPP-IV studies keeping relevant stakeholders on board and there is strong need to carry out necessary legislation at provincial as well as well federal level. Provinces may modify it according to their requirements, from river to river.
- ii. There is strong need to implement the 'River Act' in its real sense and spirit for removing encroachments, permanent settlements and undue developments in the floodplains so that flood damages can be reduced.

7.1.8 Floodplain Mapping and Zoning other than Indus River and its Tributaries

i. There is strong need to investigate the requirement of Floodplain Mapping and Zoning in the areas other than Indus River and its tributaries. These areas may include floodplains of rivers and major streams/Nullahs in Punjab, Khyber Pakhtunkhwa and Balochistan. For this purpose, provincial governments should carry out necessary investigations and studies at their own resources.

7.1.9 Community Awareness and Preparedness

- i. Governmental role in enhancing awareness and preparedness in community to fight against floods should be significant.
- ii. PIDs, NDMA, PDMA, DDMA and district management etc., should play active role through workshops, electronic and print media to create awareness in flood prone communities for preparing them to fight against floods and its after affects, awareness about encroachments and un-planned developments in floodplain areas resulting huge damages to their lives and property,

iii. Keeping in view the flood situation, flood events, social problems and government limited resources, there is need to improve the present traditional attitudes of community and concrete steps should be taken to legislate for restriction of permanent settlements in floodplains and enhance the awareness and preparedness to cope the emergency situation.

7.1.10 Institutional Capacity Building

Capacity building and training of FFC, PIDs, NDMA, PDMAs, PMD, WAPDA and Pakistan Army formations dealing with floods is recommended on priority basis.

7.2 Structural Measures

7.2.1 Flood Protection Works

- i. Repairing, strengthening and up-gradation of existing flood protection works need to be carried out on immediate basis through provincial resources to protect the population and infrastructure against flood threat.
- ii. The need for new flood protection works have been identified along with cost provision and federal agencies/government should arrange funding for their design and construction as per implementation schedule of NFPP-IV.

7.2.2 Rehabilitation and Capacity Enhancement of Barrages/Bridges

i. Rehabilitation and capacity enhancement of barrages and bridges needs special attention for their immediate execution. Necessary provisions for their studies and implementation have been made in the current NFPP-IV.

7.2.3 Dams and Storages

- i. Major reservoirs need to be investigated and constructed on priority basis to preserve the flood water to substantiate irrigation flows and controlled releases to check seawater intrusion. Construction and operation of reservoirs is under WAPDA jurisdictions and need Federal government's attention for necessary approvals, settlement of political and technical issues with the provinces and arrangement of funds.
- ii. Analysis indicate that small dams have substantial potential in mitigating flood peaks from their respective catchments. It is recommended to consider various small dams in KPK, AJ&K, Punjab and Balochistan for cumulative impact on flood mitigation. The list of small dams is given in Task-A report. The pre-feasibility/feasibility studies on these dams may be taken-up by the provinces at their own resources.

7.2.4 Breaching Sections at Barrages/Bridges and Flood Escape Channels

- i. It is highly recommended to conduct a comprehensive study of all existing breaching sections to ascertain their effectiveness and possible flow paths, flow depths, velocities and inundation extents of breach flood flows.
- ii. Feasibility study for identification of route of flood escape channel, conducted by Government of Sindh, should be further investigated for finalization of route and with respect to i) the cost of resettlement of population and relocation of major infrastructure to route the escape channel and at the disposal location, ii) confirmation of performance of intake structure (head regulator of proposed diversion

channel) to draw the proposed flood magnitude, and iii) confirmation of conveyance capacity through numerical and physical model tests.

iii. Adequate conveyance capacity within the river and urban channels needs to be restored by removing bottle necks and encroachments.

7.3 Plan Implementation and Third Party Verification

The scale and magnitude of proposed investments in flood sector requires comprehensive monitoring of activities related to funding arrangements, distributions of funds and plan implementation as per priorities. For this particular objective, a steering committee is proposed which will guide on implementation of priorities based on short term and long term needs in flood management across the country. Besides guidelines on priorities, one of the objectives of steering committee would be monitoring of various projects under plan implementation stage.

To ensure transparency and efficient utilization of funds, third party verification is proposed. It will provide important feedback on performance of plan implementation by evaluating activities through certain benchmarks and monitoring indicators. It will assure objectives of integrated flood management through structural and non-structural interventions.